

#### NORTH 24<sup>TH</sup> STREETSCAPE

PROJECT PROCESS

February 3, 2025



## ORIGINAL CONCEPT & APPLICATION

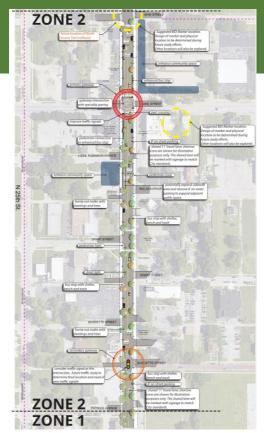
- BID has been working since 2020
- Broken into 4 phases
- Improvements shown from Cuming to Fowler
- Improvements Include:
  - sidewalks, traffic flow, landscaping, parking, and multimodal transit





### **HUD – FY 2022 CPF**

- Project Limits:
  - Ohio to Patrick
  - Zone 2
- Total Cost: \$3.6M
  - Grant: \$3.0M
  - City Match: \$600k
- Important Dates:
  - Dec 23, 2022 to Aug 31, 2030

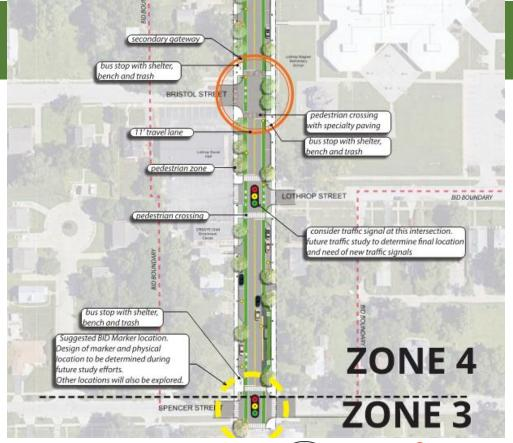






#### NDOT – FHWA CPF

- Project Limits:
  - Ohio to Sahler
  - Zone 3 & 4
- Total Cost: \$5.0M
  - Grant: \$4M
  - City Match: \$1M
- Lighting Cost: \$5.2M
  - Grant: \$4.2M
  - City Match: \$1M
- Important Dates:
  - Bid by: Sept 30, 2026



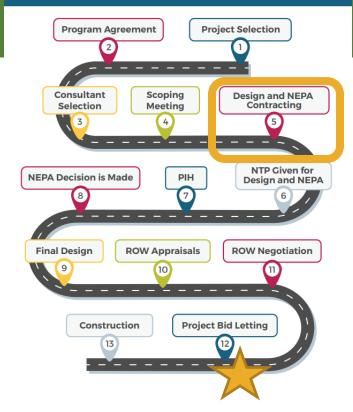




## SCHEDULE OVERVIEW

- Prioritize NDOT project
- Coordinate closely with HUD project
- Construction schedule will be determined during design

## Key Steps in the Process of Completing a Local Project

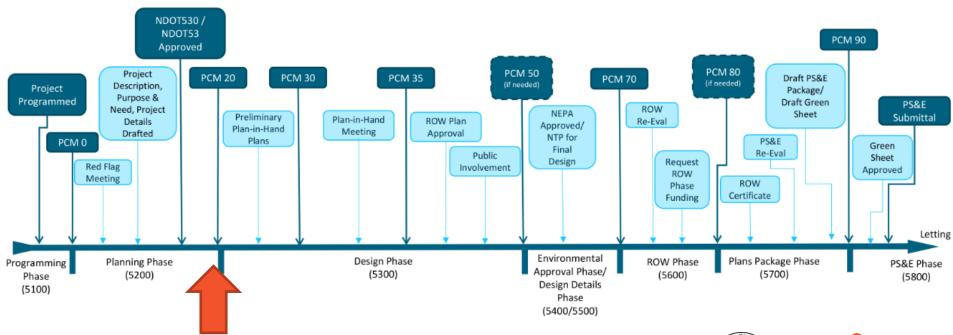






#### WHAT TO ANTICIPATE

#### Project Schedule Timeline



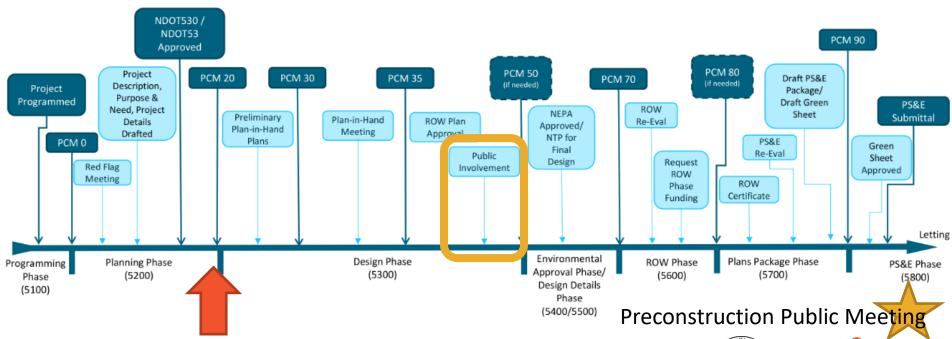
Monthly Progress Meetings (including BID representatives)





#### WHAT TO ANTICIPATE

#### Project Schedule Timeline



Monthly Progress Meetings (including BID representatives)





#### **NEXT STEPS**


- Issue Notice to Proceed (NTP) to Consultants Current HOLD on Federal Funding
  - Schemmer Engineering (PE)
  - HDR, Inc. Environmental (NEPA)
- Contract Approval
- Design Team Kick-off Meeting





### **COMPLETE STREETS**

- Review Corridor & Cross Section
  - Traffic
  - Safety (Vision Zero)
  - Active Mobility
  - Public Outreach
  - Context
  - Zoning
- Urban Design Review Board (UDRB)









### OTHER PROJECTS IN THE AREA

#### **METRO**

- Received a RAISE grant in 2021
- \$1.6 M
- Study the 24<sup>th</sup> Street corridor for potential transit enhancements.

#### **Private**

 Developments happening throughout the corridor





## KEEP OMAHA MOVING

# keepomahamoving.com

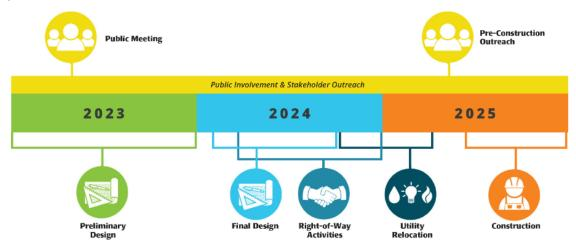
#### 33rd Street and Hamilton Street Intersection (OPW 54100)

#### **About the Project**

The 33rd Street and Hamilton Street intersection is planned to be reconstructed as a mini-roundabout in order to improve safety and reduce traveling speeds while removing a currently unwarranted traffic signal. The project will include new pavement, sidewalk improvements, ADA curb ramps, raised medians, and storm sewer improvements.



#### **Project Schedule**







### **FUTURE IMPROVEMENTS**

- BID ARPA Funding Grant
  - Safety & Security Lighting in BID
  - OPPD reimbursement agreement awarded August 6, 2024
  - Construction in 2025







## **DEAN DUNN, PE**

PROJECT MANAGER

Dean.Dunn@cityofomaha.org 402-444-3393

## **BRIAN LODES, PE**

DESIGN ENGINEER / DIVISION MANAGER

Brian.Lodes@cityofomaha.org 402-444-5106