

Project Name



Project Number

# Section 4(f) De Minimis Form

May 20, 2015 (rev. 7/11/2017)

168th Street Improvements		STPC-3811(1) & STPC-3811(2)			
Control No. Project Location (Town, County, Street)					
22209 and 22210 O	maha, Douglas County, NE (168th S	street from Q Street to Pacific Street)			
Project Description		5 'l (400H O)			
	ist of re-constructing approximately 1				
	n to just south of Oak Street, and appr	intersections of 168th and West Center			
	it would not be affected. The bridge of				
		a sidewalk on one side and a trail on			
	would remove and re-construct the ex				
four-lane concrete roadways with	raised medians. Additional auxiliary	lanes would be added to accommodate			
		<ol> <li>Other proposed features of the project</li> </ol>			
1	•	ths, making traffic signal improvements,			
	ning walls, temporary impacts to fenc xtension of stormwater culverts. The				
	OW), permanent maintenance easen				
	t area. For more details see the Draft				
Name of Section 4(f) Property (A	separate form must be completed for	each property with a de minimis impact)			
Zorinsky Lake					
Official(s) with Jurisdiction					
City of Omaha Parks, Recreation, and Public Property Department; United States Army Corps of Engineers					
Total Property Size (in acres)	Permanent Impact (in acres)	Temporary Impact (in acres)			
255 acres	0 acres	approximately 55 acres			
(area of west basin)					
Duananti Daganintian					

#### Property Description

Dam Site 18 is owned by the United States of America, with the entire dam site/project area including the outlet structures, spillway, dam, and underlying reservoir land (reservoir area) being operated by the USACE as part of the Papillion Creek and Tributaries Flood Protection Project.

Zorinsky Lake is the focal point of Dam Site 18, and as mentioned previously, is the reservoir resulting from the construction of the dam on Boxelder Creek. According to surveyed conditions in 2007, the multipurpose pool (normal operating pool) of Zorinsky Lake has a surface area of 247 acres and a capacity of 2,781 acre-feet.

Boating is a popular activity at the lake; however, boats at Zorinsky Lake are restricted to 5 mph (no wake). Since it is a no wake lake, the primary recreational boating at Zorinsky Lake consists of canoeing, kayaking, and sailing, although fishing boats are often used on the lake as well. Boating primarily occurs in the east basin as it is larger, deeper, and more easily accessible than the west basin, and because the only boat ramp is located at the east basin. Boaters wanting to access the west basin must either pass under the Zorinsky Lake Bridge or launch their boat from the shores of the west basin. For this reason, larger boats are generally more restricted to the east basin.

Answer only the questions in the applicable block (A or B). All questions in Block C must be answered.				
A. Section 4(f) De Minimis Park, Recreation Area, and Refuge Eligibility				
If the <i>de minimis</i> impact does NOT involve a park, recreation area or refuge, che proceed to Block B.	eck the N/A below and			
□ N/A				
Will the project adversely affect the activities, features, or attributes that make the pro 4(f) protection?	perty eligible for Section			
☐ Yes ☒ No				
Have measures been taken to minimize harm to the property? If Yes, explain in the Minimization, and Mitigation Measures box below.  ☐ Yes ☐ No	Avoidance,			
Have <i>de minimis</i> public involvement requirements (notice, review, comments, etc.) been completed? If Yes, describe in the Comments box below.	Date(s): 5/11/2017			
	Date(s):			
	9/27/2017; 10/3/2017			
B. Section 4(f) De Minimis Historic and Archeological Resource Eligibility				
If the <i>de minimis</i> impact does NOT involve an historic or archeological resource and proceed to Block C.	e, check the N/A below			
⊠ N/A				
Have measures been taken to minimize harm to the property? If Yes, explain in the Avoidance, Minimization, and Mitigation Measures box below.				
☐ Yes ☐ No				
Was the effect determination either "no historic properties affected" or "no adverse	e effect"? *			
☐ Yes ☐ No				

PQS Date	SHPO Date	THPO Date

# C. Additional Information

# Description of Use (Temporary and/or Permanent)

The Proposed Alternative would have minor, temporary impacts to boaters at Zorinsky Lake. During construction activities on the Zorinsky Lake Bridge, boats would not be allowed to pass under the bridge for safety reasons, which would prevent boats from moving freely between the east and west basins of Zorinsky Lake. The boat ramp is located at the southeast corner of the east basin of the lake, so boat access to the main basin would not be impacted. Although boaters would not be allowed to access the west basin via the bridge underpass, boating would still be allowed in the west basin. To access the west basin, boaters would be able to carry and launch their boat from the shorelines of the west basin. The closure of the bridge underpass would primarily impact larger boats as they would not be able to access the west basin; however, this is only a minor impact as the more utilized east basin of the lake would remain accessible throughout construction. The closure is anticipated to be in place for up to one year, with both projects taking approximately two years overall. The City's Parks, Recreation, and Public Property Department has been informed of the closure. They indicated that the west basin is primarily used by fishermen, and that individuals would still be able to fish and launch small watercraft from the shores of the west basin.

# Avoidance, Minimization, and Mitigation Measures

To minimize harm from the closure of boat access under the bridge, boats would be allowed to be put into the west basin using the parking lot on South Lake Access Road. The Parks Department indicated that providing a temporary boat ramp to mitigate the underpass closure was not desirable due to the cost and additional impacts from constructing a temporary ramp, as well as the need to cross Zorinsky Lake Trail when launching boats from the ramp (Dennis Bryers, Park Planner, personal communication, October 19, 2016). The action of temporarily closing the bridge underpass to boaters would not adversely affect the activities, features, or attributes that make the property eligible for Section 4(f) protection.

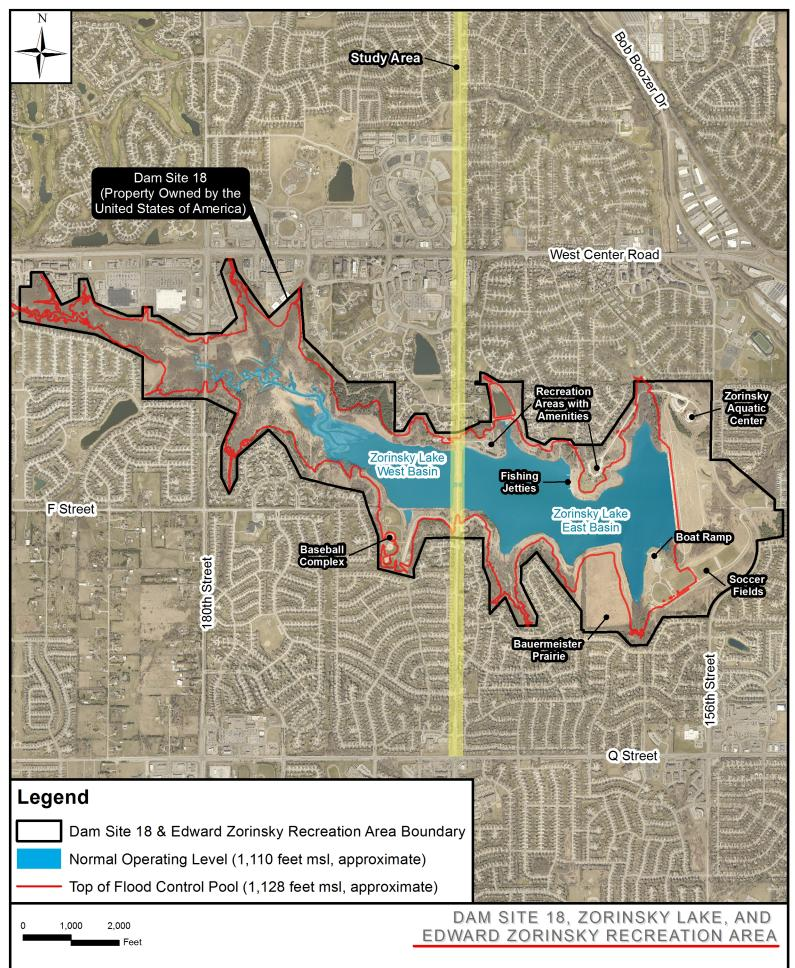
# Comments

Zorinsky Lake is a public park used primarily for recreation. As such, the lake qualifies for certain protections under Section 4(f) of the Department of Transportation Act. FHWA, in cooperation with the official with jurisdiction over the property, is responsible for making all decisions related to Section 4(f) compliance. FHWA may approve the use of a Section 4(f) resource if it is determined that, after taking into consideration public input, the use of the property, including any measure(s) to minimize harm (such as any avoidance, minimization, mitigation, or enhancement measures) committed to by the applicant will have a de minimis impact on the property (23 CFR 774.3(b)). 23 CFR 774.17 defines a de minimis impact for parks, recreation areas and wildlife and waterfowl refuges as one that will not adversely affect the features, attributes, or activities qualifying the property for protection under Section 4(f).

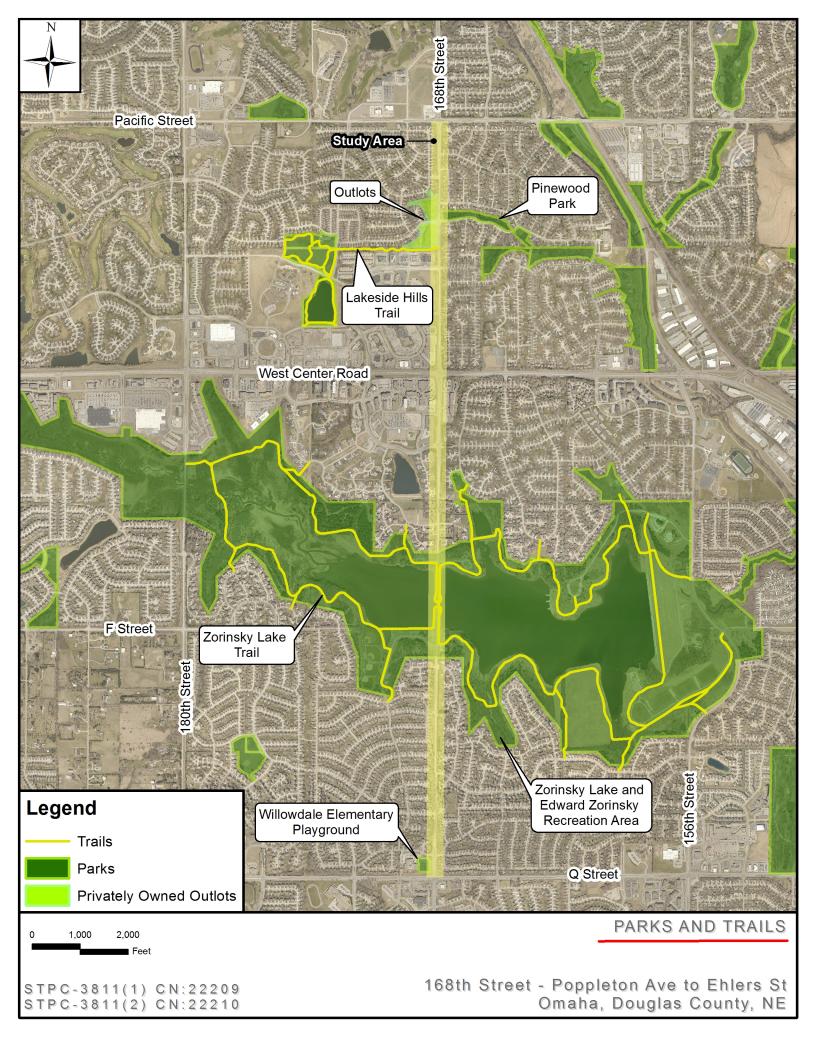
Zorinsky Lake is a recreational waterway, used by boaters and anglers. As such, it qualifies for certain protections under Section 4(f). Based on the impacts and measures to minimize harm during construction as stated above, the 168th Street Improvements project would result in a de minimis impact to the lake itself.

<sup>\*</sup> The PQS field will always be filled out. If there is a date in the SHPO or THPO field, this would indicate the entity is the Official with Jurisdiction and they were informed of FHWA's intent to apply *de minimis* via project-specific correspondence. The date in the field would be the date the entity concurred on the Section 106 effect determination. A notation of "N/A" in the field indicates the entity was not the Official with Jurisdiction. "Programmatic" in the SHPO field indicates that a determination of "no historic properties affected" or "no adverse effect" was made for the project per the Section 106 Programmatic Agreement and the *de minimis* notification was provided via letter agreement with the SHPO.

Are detailed maps included, showing current and proposed right-of-way, property boundaries, access, and existing and planned property features?    Yes				
Are detailed maps included, showing current and proposed right-of-way, property boundaries, access, and existing and planned property features?    Yes	2017. Impacts to 4(f) properties were disclosed, and comments were taken during and following the meeting.			
existing and planned property features?  Yes No  Is documentation of public involvement attached?  Yes No No N/A (for historic resources)  Is concurrence from the Official(s) with Jurisdiction (and Consulting Parties, for historic properties) attached?  Yes No  Additional Attachments (If Applicable)  Approval Signatures  The project involves a de minimis use of the Section 4(f) property. Harm to the park, recreation land, wildlife or waterfowl refuge, or historic property has been avoided or mitigated to minimize impacts to the qualifying characteristics and/or functions of the resource. Based on the scope of the undertaking, the fact that the undertaking does not adversely affect the function/qualities of the Section 4(f) property on a permanent or temporary basis, and with agreement from the Official(s) with Jurisdiction, the proposed action constitutes a de minimis use.  Preparer  Date:  NDOT Environmental Manager  Date:	De Minimis Documentation			
Is documentation of public involvement attached?  Yes No N/A (for historic resources)  Is concurrence from the Official(s) with Jurisdiction (and Consulting Parties, for historic properties) attached?  Yes No  Additional Attachments (If Applicable)  Approval Signatures  The project involves a de minimis use of the Section 4(f) property. Harm to the park, recreation land, wildlife or waterfowl refuge, or historic property has been avoided or mitigated to minimize impacts to the qualifying characteristics and/or functions of the resource. Based on the scope of the undertaking, the fact that the undertaking does not adversely affect the function/qualities of the Section 4(f) property on a permanent or temporary basis, and with agreement from the Official(s) with Jurisdiction, the proposed action constitutes a de minimis use.  Preparer  Date:  Date:  NDOT Environmental Manager  Date:	Are detailed maps included, showing current and proposed right-of-way existing and planned property features?	property boundaries, access, and		
Yes				
Is concurrence from the Official(s) with Jurisdiction (and Consulting Parties, for historic properties) attached?  Yes No Additional Attachments (If Applicable)  Approval Signatures The project involves a de minimis use of the Section 4(f) property. Harm to the park, recreation land, wildlife or waterfowl refuge, or historic property has been avoided or mitigated to minimize impacts to the qualifying characteristics and/or functions of the resource. Based on the scope of the undertaking, the fact that the undertaking does not adversely affect the function/qualities of the Section 4(f) property on a permanent or temporary basis, and with agreement from the Official(s) with Jurisdiction, the proposed action constitutes a de minimis use.  Preparer  Date:  Date:  NDOT Environmental Manager  Date:	Is documentation of public involvement attached?			
Approval Signatures The project involves a <i>de minimis</i> use of the Section 4(f) property. Harm to the park, recreation land, wildlife or waterfowl refuge, or historic property has been avoided or mitigated to minimize impacts to the qualifying characteristics and/or functions of the resource. Based on the scope of the undertaking, the fact that the undertaking does not adversely affect the function/qualities of the Section 4(f) property on a permanent or temporary basis, and with agreement from the Official(s) with Jurisdiction, the proposed action constitutes a <i>de minimis</i> use.  Preparer  Date:  NDOT Environmental Manager  Date:				
Approval Signatures  The project involves a <i>de minimis</i> use of the Section 4(f) property. Harm to the park, recreation land, wildlife or waterfowl refuge, or historic property has been avoided or mitigated to minimize impacts to the qualifying characteristics and/or functions of the resource. Based on the scope of the undertaking, the fact that the undertaking does not adversely affect the function/qualities of the Section 4(f) property on a permanent or temporary basis, and with agreement from the Official(s) with Jurisdiction, the proposed action constitutes a <i>de minimis</i> use.  Preparer  Date:  Date:  NDOT Environmental Manager  Date:	Is concurrence from the Official(s) with Jurisdiction (and Consulting Part attached?	ies, for historic properties)		
Approval Signatures  The project involves a <i>de minimis</i> use of the Section 4(f) property. Harm to the park, recreation land, wildlife or waterfowl refuge, or historic property has been avoided or mitigated to minimize impacts to the qualifying characteristics and/or functions of the resource. Based on the scope of the undertaking, the fact that the undertaking does not adversely affect the function/qualities of the Section 4(f) property on a permanent or temporary basis, and with agreement from the Official(s) with Jurisdiction, the proposed action constitutes a <i>de minimis</i> use.  Preparer  Date:    Date:				
The project involves a <i>de minimis</i> use of the Section 4(f) property. Harm to the park, recreation land, wildlife or waterfowl refuge, or historic property has been avoided or mitigated to minimize impacts to the qualifying characteristics and/or functions of the resource. Based on the scope of the undertaking, the fact that the undertaking does not adversely affect the function/qualities of the Section 4(f) property on a permanent or temporary basis, and with agreement from the Official(s) with Jurisdiction, the proposed action constitutes a <i>de minimis</i> use.  Preparer  Date:  NDOT Environmental Manager  Date:	Additional Attachments (If Applicable)			
The project involves a <i>de minimis</i> use of the Section 4(f) property. Harm to the park, recreation land, wildlife or waterfowl refuge, or historic property has been avoided or mitigated to minimize impacts to the qualifying characteristics and/or functions of the resource. Based on the scope of the undertaking, the fact that the undertaking does not adversely affect the function/qualities of the Section 4(f) property on a permanent or temporary basis, and with agreement from the Official(s) with Jurisdiction, the proposed action constitutes a <i>de minimis</i> use.  Preparer  Date:  NDOT Environmental Manager  Date:				
The project involves a <i>de minimis</i> use of the Section 4(f) property. Harm to the park, recreation land, wildlife or waterfowl refuge, or historic property has been avoided or mitigated to minimize impacts to the qualifying characteristics and/or functions of the resource. Based on the scope of the undertaking, the fact that the undertaking does not adversely affect the function/qualities of the Section 4(f) property on a permanent or temporary basis, and with agreement from the Official(s) with Jurisdiction, the proposed action constitutes a <i>de minimis</i> use.  Preparer  Date:  NDOT Environmental Manager  Date:				
or waterfowl refuge, or historic property has been avoided or mitigated to minimize impacts to the qualifying characteristics and/or functions of the resource. Based on the scope of the undertaking, the fact that the undertaking does not adversely affect the function/qualities of the Section 4(f) property on a permanent or temporary basis, and with agreement from the Official(s) with Jurisdiction, the proposed action constitutes a de minimis use.  Preparer  Date:    Date:	Approval Signatures			
Craig Mielke, PWS  10/4/2017  NDOT Environmental Manager  Date:	or waterfowl refuge, or historic property has been avoided or mitigated to m characteristics and/or functions of the resource. Based on the scope of the undertaking does not adversely affect the function/qualities of the Section 4	ninimize impacts to the qualifying undertaking, the fact that the (f) property on a permanent or		
NDOT Environmental Manager Date:	Preparer	Date:		
	Craig Mielle Craig Mielke, PWS	10/4/2017		
FHWA Environmental Date:	NDOT Environmental Manager	Date:		
FHWA Environmental Date:				
	FHWA Environmental	Date:		



STPC-3811(1) CN:22209 STPC-3811(2) CN:22210 168th Street - Poppleton Ave to Ehlers St Omaha, Douglas County, NE



# **PUBLIC NOTICES**

**Public Notices** 

APPLICATION FOR REGISTRATION OF TRADE NAME
Trade Name: Corwin Toyota of Bellevue Name of Applicant: Corwin Imports of NeLLC
Address: 201 40th Street South, PO Box 3005 Fargo ND 58103-3005
Applicant is a Limited Liability Company. If other than an individual, state under whose laws entity was formed: North Dakota Date of first use of name in Nebraska: Date of filling Date of filling Date of filling: 04/24/2017
General nature of usiness: Motor vehicle dealership /s/Daniel M. Wilson Applicant or Legal Representative

# **Bid Notice**

umboldt Table Rock teinauer Public chools will be accepting bids to erect a 30 x 0 foot metal shop uilding, including rainage and concrete work. There will be a reeting for those incrested on May 8th at 30 PM in the Board onference room at 30 PM in the Board onference room at 10 Central Ave. in lumboldt. Contact herri Edmundson, Suerintendent, no later han Tuesday, May 2nd a information acket. Sherriedmunds n@htrstitans.org or 02-862-2151.

NOTICE OF ANNUAL MEETING OF MEMBERS OF PACIFIC MUTUAL HOLDING COMPANY

The Pacific Mutual Holding Company 2017
Annual Meeting of Members (Annual Meeting) will be held in Wednesday, May 24, 2017, at 11:30 a.m., Pacific Time, at 700
Newport Center Drive, Newport Beach, California 92660 and is open to Pacific Life Insurance Company oolicyholders and contract holders as members of Pacific Mutual Holding Company. The purpose of the Annual Meeting is the election of directors to the Pacific Mutual Holding Company Board of Pacific Mutual Holding Company Board of Denotator Board

Company Board of Directors and such other business as may properly come before the meeting. Jane M. Guon, Secretary

# **PUBLIC NOTICE**

NOTICE OF MEETING VETERANS' **ADVISORY** COMMISSION

the Veterans' Advisory commission will hold a neeting on Wednes-lay, May 10, 2017 at 0:00 a.m. at the Ne-oraska Department of 'eterans' Affairs, 301 sentennial Mail South, st Floor, Lincoln, Ne-oraska.

copy of the agenda vill be available during he hours of 8:00 a.m.
o 5:00 p.m. at the Neoraska Department of
veterans' Affairs, State **Public Notices** 

**Public Notices** 

**Public Notices** 

**Public Notices** 

**Public Notices** 

**Public Notices** 

# CITY OF OMAHA NOTICE OF HIGHWAY PUBLIC HEARING

STPC-3811(1) and STPC-3811(2) 168th Street Improvements -Poppleton Avenue to Ehlers Street; CN 22209 and CN 22210

> Thursday, May 11; 6:30-8:30 PM Russell Middle School, 5304 S. 172nd Street, Omaha, NE

The City of Omaha will hold a Public Hearing in an open house format regarding improvements to 168th Street from Poppleton Avenue to Ehlers Street (or more generally from Pacific Street to Q Street), in Omaha, Douglas County, Nebraska. The meeting will be held at Russell Middle School, on Thursday, May 11, 2017 and will include an Open House from 6:30-7:00 PM; a Formal Presentation from 7:00-7:30 PM; a Public Forum from 7:30-8:00 PM; and an Open House from 8:00-8:30.

The Public Hearing is being held to provide information to the public and receive input regarding the design and development of this project. Roadway and right-of way plans will be further developed after the Public Hearing. The public is invited to attend and present comments and questions on the proposed project. Current design information will be displayed and personnel from the City of Omaha will be present to answer questions and receive comments.

A Draft Environmental Assessment (DEA) has been prepared for this project in accordance with regulations of the National Environmental Policy Act (NEPA). The DEA will be made available for review at the Public Hearing, and will also be available for review for a 30 day comment period, beginning on April 26, 2017 and ending on May 26, 2017.

The proposed project is identified as STPC-3811(1) and STPC 3811(2) 168th Street Improvements. The proposed design would consist of re-constructing approximately 1.5 miles of 168th Street, starting at Ehlers Street and extending north to just south of Oak Street, and approximately 0.80 miles of 168th Street starting at Gold Street and extending north to Poppleton Avenue. The intersections of 168th and West Center Road, Pacific Street, and Q Street would not be affected. The bridge over Zorinsky Lake would be rehabilitated and widened to allow for four lanes of vehicular traffic with a sidewalk on one side and a trail on the other. Federal funds would be used for the project, and the Federal Highway Administration (FHWA) is the lead federal agency.

The purpose of this project is to improve local and regional mobility by enhancing the vehicular transportation system and improving connectivity, reducing driver delays, and improving pedestrian accessibility along the 168th Street corridor. The project is needed due to insufficient roadway capacity, inadequate bridge conditions, discontinuity with adjacent roadways and intersections, and inadequate pedestrian facilities within the corridor.

The proposed project would remove and re-construct the existing two-lane asphalt roadways to four-lane concrete roadways with raised medians. Additional auxiliary lanes would be added to accommodate turning movements and to increase the traffic capacity of the roadways. Construction is anticipated to begin in 2020, and would continue through 2021. Additional project information will be available at the **Public Hearing** 

Other proposed features of the project include constructing new ADA compliant sidewalks and shared use paths, making traffic signal improvements, constructing noise walls and retaining walls, temporary impacts to fences and landscaping, re-location of utilities, and the replacement or extension of stormwater culverts.

The current designs will require the acquisition of new right-of-way (ROW), permanent maintenance easements, and temporary construction easements throughout the project area

There would be minor impacts to recreational properties as part of this project. These impacts are being considered under Section 4(f) of the Department of Transportation Act, and require public review prior to being approved. Specifically, these impacts include temporary access restrictions to the Zorinsky Lake Trail, the lake itself, the passive recreational grassland areas, as well as active recreation areas such as shelters and baseball fields, as well as a minor use of land from Pinewood Park for the re-construction of a culvert and to raise the road grade. These impacts have been considered by the City of Omaha Parks and Recreation Department and the United States Corps of Engineers, but also require public consideration.

Raising the roadway would have minor impacts to the Dam Site 18 (Zorinsky Lake) flood storage capacity, which would be offset by excavation of two areas on the west side of 168" Street, both north and south of the lake itself. These areas would be converted into permanent stormwater detention basins, and would treat stormwater runoff from the roadway before entering Zorinsky Lake.

Impacts to Lakeside Hospital have been considered and coordination has taken place with the hospital and emergency service providers, including the Omaha Fire Department. Measures will be taken to direct traffic and minimize impacts to the public accessing the hospital.

The Public Hearing is set up such that participants can gather as much information as they desire and leave as they wish. The "Open House" portions of the hearing will allow the public to gather pertinent information about the project and speak one-on-one with project personnel. The "Formal Presentation" portion of the hearing will include a prepared presentation with maps and other information about the project so that all participants receive the same basic project information. The "Public Forum" will allow individuals to express their opinions to all assembled and to hear other participants' comments and opinions. Comments will be recorded at the hearing, and will also be accepted for 15 days following the hearing, or until May 26, 2017.

The City of Omaha will make every reasonable accommodation to provide an accessible meeting facility for all persons. Appropriate provisions for the hearing or visually challenged, or for persons with limited English proficiency (LEP) will be made if the City of Omaha is notified by May 4, 2017. Requests for accommodations, inquiries, and public comments should be submitted to:

Design Division, Omaha Public Works Department 1819 Farnam St, Suite 604 Omaha, NE 68183 402-444-4191, Jon.Meyer@cityofomaha.org

The DEA will be available for review at the following locations:

- · City of Omaha Public Works, 1819 Farnam Street, 6th Floor, Omaha, NE
- City of Omaha Equipment Maintenance, 5225 Dayton St, Omaha, NE
   Millard Library, 13214 Westwood Lane, Omaha, NE
- NDOR District 2 Office, 108th Street, Omaha, NE
- NDOR Headquarters, 1500 Highway 2, Lincoln, NE
- FHWA Nebraska Division, 100 Centennial Mall North, Lincoln, NE

For more information, or to review the DEA, visit https://publicworks.cityofomaha.org/public-works-projects and click on "168" Street Poppleton to Ehlers'



Nebraska State College System

# **REQUEST FOR PROPOSALS NOTICE**

The Board of Trustees of the Nebraska State Colleges seeks proposals for an Information Security Risk Assessment (ISRA) of information technology systems in accordance with the terms of a Request for Proposal (RFP). A copy of the RFP may be obtained by contacting the Nebraska State College System Office, 1327 H Street, Suite 200, Lincoln, NE 68508; (402) 471-2505; or by email to shotovy@nscs.edu. The RFP is also available online at www.nscs.edu. To be considered, proposals must be received by 2:00 p.m. CDT, Thursday, June 1, 2017.

# REQUEST FOR **PROPOSAL Adaptive Signal Control Technology** Project for the City of

Omaha, Nebraska

Recipients of this Request for Proposal (RFP) are invited to prepare and submit a responsive proposal for the selection and deployment of an adaptive signal control technology system along the following two corridors in the City of Omaha area: Project No. HSIP-6-7(180) C.N. 22482 Dodge Street and Project No. HSIP-5023(18) C.N. 22695 84th Street. After a review of submitted proposal(s) and an interview of shortlisted Vendor(s), the City will enter into a contract with a single Vendor.

The Request for Proposal documents can be downloaded from the following website: Douglas County Purchasing: www.douglascountypurchasi no.org

Written questions are due no later than 4:00 p .m. CDST, on April 26, 2017, and should be sent to the procure-ment contact, Eric Carl-son at eric.carlson@ douglascounty-ne.gov

Questions should be plainly labeled "Ques-tions for RFP on Adap-tive Signal Control Technology".

You can easily sell your sofa or other furnishings. Home Furnishings ad

> Omaha World Herald Classifieds (402) 342-6633

Construction &



Public Works Department Omaha/Douglas Civic Center 1819 Farnam Street, Suite 601 Omaha, Nebraska 68183-0601 (402) 444-5220 Fax (402) 444-5248

Robert G. Stubbe, P.E. Public Works Director

Mr. Brook Bench, Director City of Omaha Parks, Recreation, and Public Property Department 1819 Farnam St Suite 701 Omaha, NE 68183

RE:

Section 4(f) Compliance – 168<sup>th</sup> Street Improvements Project

City of Omaha

Project Numbers: STPC-3811(1) & STPC-3811(2)

Control Numbers: 22209 &22210

Dear Mr. Bench,

As an official with jurisdiction over the Zorinsky Lake Trail and the Edward Zorinsky Recreation Area, we are requesting your concurrence on the "use" of these resources in regards to Section 4(f) of the US Department of Transportation Act.

Specifically, we are requesting your concurrence that the temporary closure and reconfiguration of the Zorinsky Trail for the proposed 168<sup>th</sup> Street Improvements project would not adversely affect any protected activities, features, or attributes that make the properties eligible for Section 4(f) protection as defined in 23 CFR 774.17. The proposed project would temporarily close and reconfigure the existing segments of the Zorinsky Lake Trail adjacent to 168<sup>th</sup> Street, as well as construct new segments of trail and sidewalk to improve pedestrian and bike mobility. Additional details on the requirements of Section 4(f) and a description of the proposed impacts to the Zorinsky Trail and Edward Zorinsky Recreation Area are provided below.

#### Section 4(f) Background

Section 4(f) of the *U.S. Department of Transportation Act of 1966* states that the FHWA may approve a transportation program or project requiring the use of publicly owned land of a public park, recreation area, or wildlife and waterfowl refuge of national, State, or local significance, or land of an historic site of national, State, or local significance (as determined by the Federal, State, or local officials having jurisdiction over the park, area, refuge, or site) *only if* 

- 1. There is no prudent and feasible alternative to the use of land.
- 2. The program or project includes all possible planning to minimize harm to the park, recreation area, wildlife and waterfowl refuge, or historic site resulting from the use.

Mr. Brook Bench 9-25-2017 Page 2 of 6

A "use" of a section 4(f) resource can be permanent (i.e. when land is actually incorporated into a transportation facility), temporary (i.e. when land is temporarily used for construction purposes and then restored), or constructive (i.e. where there is no physical use of the property, yet the proximity of the impacts to a nearby or adjacent property are so great that they substantially impair the property's protected activities and features).

In order to qualify under Section 4(f) protection, a resource must meet the following criteria:

- · Must be publicly owned;
- Must be open to the public;
- Major purpose must be for recreation; and
- Must be significant as a park or recreation area.

# Edward Zorinsky Recreation Area, Zorinsky Lake Trail, and Zorinsky Lake

The property for Dam Site 18 is owned by the USACE. The Edward Zorinsky Recreation Area is managed by the City of Omaha, and is an overlay on top of the USACE owned land for Dam Site 18. Therefore, the recreation area boundaries are coincident with the property limits of the land owned by the Federal government. The recreation area totals 1,023 acres of land and water, with its boundaries generally extending from West Center Road at the northernmost limits to Rolling Ridge Road (north of Q Street) at its southernmost limits, and from 156<sup>th</sup> to 192<sup>nd</sup> Street. The west side of the recreation area (i.e. west of 168<sup>th</sup> Street) is primarily a mixture of moderately to heavily wooded land and open grassland areas, while the east side of the recreation is more heavily used for recreation and features more recreational facilities. The west side of the recreation area includes the western basin of Zorinsky Lake, the Zorinsky Lake Trail, a baseball complex, and two parking areas. The east side of the recreation area includes the main basin of Zorinsky Lake, an aquatic center, Bauermeister Prairie, three playgrounds, three soccer fields, the Zorinsky Lake Trail, a fishing dock, a boat ramp, three fishing jetties, picnic shelters, restroom facilities, and multiple parking areas.

The Zorinsky Lake Trail surrounds Zorinsky Lake for a total trail length of 7.4 miles. This trail also runs along both sides of 168<sup>th</sup> Street, and passes under the 168<sup>th</sup> Street bridge. The trail is generally split into an east and west side by 168<sup>th</sup> Street, but retains connectivity via the trail crossing under the 168<sup>th</sup> Street bridge. The 168<sup>th</sup> Street bridge also has a pedestrian crossing on the east side of the bridge which allows pedestrians and trail users to cross over Zorinsky Lake; there is not a pedestrian crossing on the west side of the bridge.

Boating is also a popular activity at the 255 acre lake; however, boats at Zorinsky Lake are restricted to 5 mph (no wake). Since it is a no wake lake, the primary recreational boating at Zorinsky Lake consists of canoeing, kayaking, and sailing, although fishing boats are often used on the lake as well. Boating primarily occurs in the east basin as it is larger, deeper, and more easily accessible than the west basin, and because the only boat ramp is located at the east basin. Boaters wanting to access the west basin must either pass under the Zorinsky Lake Bridge or launch their boat from the shores of the west basin. For this reason, larger boats are generally more restricted to the east basin.

# Proposed Impacts

For more details and explanations of the proposed impacts and mitigation commitments, please refer to the attached excerpt from the Draft Environmental Assessment, Section 3.7, Parks, Recreation Areas, and Trails (Section 4(f) Resources).

# Dam Site 18/Edward Zorinsky Recreation Area Impacts

The 168<sup>th</sup> Street Improvements project would require the placement of approximately 11,000 cu yds of fill material within the flood storage zone of Dam Site 18, in order to widen the road embankments to allow for a wider roadway and bridge as well as construct and reconfigure trails and sidewalks along 168<sup>th</sup> Street.

It is USACE Omaha District policy to have a balance of cut and fill, with no net loss of flood control storage on USACE reservoir lands. As such, USACE has requested the excavation of fill material from within the flood storage zone of Dam Site 18 (between 1110 mean sea level (msl) and 1128 msl) to offset the loss of flood storage capacity brought about by the 168<sup>th</sup> Street Improvements project.

Two excavation sites have been identified to meet the need to balance cut and fill and maintain the flood storage capacity at Dam Site 18. The excavation sites are located west of 168th Street at the northeast and southeast corners of the west basin of Zorinsky Lake. Figure 3.12 in the attached excerpt from the Draft EA illustrates the general location of the excavation sites. Excavating on the west side of 168th Street would avoid impacts to the more heavily used recreational facilities on the east side the roadway. Excavation would occur in upland areas above the existing ordinary high water mark (OHWM) of Zorinsky Lake and outside of wetlands to the maximum extent possible. The excavation would include the removal of approximately 11,000 cu yds of fill material from within the flood storage zone, which would offset the amount of fill needed to be placed in this zone as part of the 168th Street Improvements project. Excavation activities would also involve tree removal. The excavated material would be used elsewhere on the project site if deemed suitable to meet the necessary fill requirements for the project. If the fill material is deemed unsuitable for project requirements, it would be hauled off-site. Upon completion, the excavation sites would be converted into stormwater detention areas, to improve the quality of the road runoff water before being released into Zorinsky Lake. Currently, storm water flows directly off the asphalt roadway, into roadside ditches, and empties into Zorinsky Lake with minimal filtration. The construction of these storm water detention areas will increase filtration, reduce sedimentation, and improve overall water quality in Zorinsky Lake.

#### Zorinsky Lake Trail Impacts

The proposed project would widen and reconstruct the roadway and bridge through Zorinsky Lake and Recreation Area (Zorinsky Lake recreation area). The proposed project would also reconfigure existing segments of the Zorinsky Lake Trial adjacent to 168<sup>th</sup> Street and construct new segments of trail and sidewalk to improve pedestrian and bike mobility. Additionally, the proposed project

would involve two excavation sites west of 168<sup>th</sup> Street at the northeast and southeast corners of the west basin of Zorinsky Lake. These construction activities would result in the need to temporarily close the Zorinsky Lake Trail. The proposed project would temporarily impact approximately one mile of the estimated 7.4-mile Zorinsky Lake Trail. Improvements to the Zorinsky Lake Trail include:

- Constructing a 10-foot-wide trail in place of the existing 8-foot-wide trail along the east and west sides of 168<sup>th</sup> Street through Zorinsky Recreation Area.
- Constructing a 7-foot-wide sidewalk for a west access connection to the bridge and constructing a 6-foot sidewalk on the west side of the bridge.
- Constructing a 12-foot-wide multi-use path on the east side of the bridge.
- Constructing sidewalks which provide connectivity from the north and south to the Zorinsky Lake Trail.
- Constructing a signalized at-grade crossing at the Zorinsky Lake South Access Road.

Upon project completion, the existing 10-foot-wide trails under the bridge on the north and south embankments would remain to provide connectivity between the east and west side of the trail.

Figure 3.12 in the attached excerpt from the Draft EA illustrates the temporary and permanent trail impacts.

# Zorinsky Lake Impacts

The Proposed Alternative would have minor, temporary impacts to boaters at Zorinsky Lake. During construction activities on the Zorinsky Lake Bridge, boats would not be allowed to pass under the bridge for safety reasons, which would prevent boats from moving freely between the east and west basins of Zorinsky Lake. The boat ramp is located at the southeast corner of the east basin of the lake, so boat access to the main basin would not be impacted. Although boaters would not be allowed to access the west basin via the bridge underpass, boating would still be allowed in the west basin. To access the west basin, boaters would be able to carry and launch their boat from the shorelines of the west basin. The closure of the bridge underpass would primarily impact larger boats as they would not be able to access the west basin; however, this is only a minor impact as the more utilized east basin of the lake would remain accessible throughout construction. The closure is anticipated to be in place for up to one year, with both projects taking approximately two years overall. The City's Parks, Recreation, and Public Property Department has been informed of the closure. They indicated that west basin is primarily used by fishermen, and that individuals would still be able to fish and launch small watercraft from the shores of the west basin.

#### Measures to Minimize Harm

The two excavation sites were selected in consultation with the USACE and the City of Omaha Parks, Recreation, and Public Property Department, and avoid impacts to wetlands, active recreation facilities (i.e. trails, parking lots, sports fields), as well as heavily wooded or landscaped areas. In addition, the

amount of excavation has been reduced from original estimates of nearly 40,000 cu yds, which would have been needed if the bridge over Zorinsky Lake would have been replaced. These avoidance and minimization efforts were made possible by the City of Omaha and the Nebraska Department of Roads agreeing to maintain an 8 foot clearance for the trails under 168<sup>th</sup> Street, instead of requiring 10 feet of clearance. In summary, the proposed project has included all possible planning to minimize harm to the recreation site. The existing trail crossing under 168<sup>th</sup> Street would remain open following construction and would have an 8 foot vertical clearance. Although the recommended clearance for trail crossings is 10 feet, meeting the recommended clearance would have resulted in the need to excavate upwards of 40,000 cubic yards (cu yds) of fill at Zorinsky Recreation Area; whereas utilizing the 8 foot minimum trail clearance results in approximately 11,000 cu yds of excavation. Utilizing the 8 foot clearance allows the trail to remain open following construction, and results in less excavation. The decision to maintain the 8 foot minimum vertical clearance for the trails under 168<sup>th</sup> Street was made in consultation with the City of Omaha Parks and Recreation Department and Nebraska Department of Roads.

A temporary at-grade crossing would be provided for trail users to maintain mobility between the east and west segments of the trail during construction. This temporary crossing would be located at the Zorinsky Lake North Access Road, and would be painted and signed during construction. Additionally, it is intended to have the signalized at-grade crossing at the Zorinsky Lake South Access Road completed prior to the closing of the trail under the bridge in order to maintain mobility between the east and west segments of the trail during construction. The signalized at-grade crossing would result in future improved mobility between the east and west segments upon completion of construction.

To minimize harm from the closure of boat access under the bridge, boats would be allowed to be put into the west basin using the parking lot on South Lake Access Road. The Parks Department indicated that providing a temporary boat ramp to mitigate the underpass closure was not desirable due to the cost and additional impacts from constructing a temporary ramp, as well as the need to cross Zorinsky Lake Trail when launching boats from the ramp (Dennis Bryers, personal communication, October 19, 2016). The action of temporarily closing the bridge underpass to boaters would not adversely affect the activities, features, or attributes that make the property eligible for Section 4(f) protection.

In summary, the proposed project has included all possible planning to minimize harm to the recreation site.

#### Section 4(f) De Minimis Determination

The Edward Zorinsky Recreation Area is a public park used primarily for recreation. As such, the park qualifies for certain protections under Section 4(f) of the Department of Transportation Act. FHWA, in cooperation with the official with jurisdiction over the property, is responsible for making all decisions related to Section 4(f) compliance. FHWA may approve the use of a Section 4(f) resource if it is determined that the use of the property, including any measure(s) to minimize harm (such as any avoidance, minimization, mitigation, or enhancement measures) committed to by the applicant will have a de minimis impact on the property (23 CFR 774.3(b)). 23 CFR 774.17 defines a de minimis impact for parks,

Mr. Brook Bench 9-25-2017 Page 6 of 6

recreation areas and wildlife and waterfowl refuges as one that will not adversely affect the features, attributes, or activities qualifying the property for protection under Section 4(f).

The excavation sites do not contain any active recreational features, and are in areas that are otherwise not generally used for recreation. The proposed excavation is necessary to maintain the flood storage capacity of Dam Site 18, and satisfies USACE requirements to balance cut and fill at reservoir projects. Although trees would be removed within the recreation area, they would be mitigated according to the City of Omaha Parks and Recreation Department mitigation policy and the Green Streets Plan for Omaha at an alternate location within the property. Additionally, the conversion of the excavation sites to storm water detention areas would improve water quality in Zorinsky Lake by reducing the amount of sediment and other pollutants entering the lake from the roadway runoff. Based upon the minor nature of the excavation in comparison to the overall property, as well as the water quality improvements to Zorinsky Lake, it appears that the 168<sup>th</sup> Street Improvements project would have no adverse effects and would qualify for a *de minimis* determination for the Edward Zorinsky Recreation Area.

The Zorinsky Lake Trail is a shared-use path designated primarily for recreation. As such, the Zorinsky Lake Trail qualifies for certain protections under Section 4(f). Based upon the impacts and improvements to the Zorinsky Lake Trail stated above, it appears that the 168<sup>th</sup> Street Improvements project would have no adverse effects and qualify for a *de minimis* determination for the Zorinsky Lake Trail.

Zorinsky Lake is a recreational waterway, used by boaters and anglers. As such, it qualifies for certain protections under Section 4(f). Based on the impacts and measures to minimize harm during construction as stated above, it appears that the 168<sup>th</sup> Street Improvements project would have no adverse effects and qualify for a *de minimis* determination for the lake itself.

A Public Hearing was held on May 11, 2017 and a public comment period for the Draft EA ran from April 26, 2017 to May 25, 2017. Comments received have been provided to your office electronically via email.

We would appreciate a response on these matters within 30 days. If you need any further information or wish to discuss the project, please contact me at 402-444-4191.

Sincerely.

Joa Meyer, City of Omaha Public Works

Responsible Charge

Mr. Brook Bench 9-25-2017 Page 7 of 6

# **Concurrence**

The City of Omaha Public Works Department is requesting the City of Omaha's Department of Parks, Recreation and Public Property, as the Official with Jurisdiction over the Zorinsky Lake Recreation Area, Zorinsky Lake, and the Zorinsky Lake Trail, to concur that the proposed 168<sup>th</sup> Street Improvements Project would not adversely affect any protected activities, features, or attributes that make these properties eligible for Section 4(f) protection. Please acknowledge your concurrence by signing on the line below.

Official with Jurisdiction

Date



Public Works Department Omaha/Douglas Civic Center 1819 Farnam Street, Suite 601 Omaha, Nebraska 68183-0601 (402) 444-5220 Fax (402) 444-5248

Robert G. Stubbe, P.E. Public Works Director

U.S. Army Corps of Engineers Missouri River Project Office 9901 John J Pershing Drive Omaha, NE 68112-1547

RE:

Section 4(f) Concurrence – 168th Street Improvements Project

City of Omaha

Project Numbers: STPC-3811(1) & STPC-3811(2)

Control Numbers: 22209 & 22210

Dear Mr. David F. Sobczyk,

As an official with jurisdiction over Papillion Creek Dam Site 18, also known as Zorinsky Lake and Edward Zorinsky Recreation Area, we are requesting your concurrence on the "use" of this resource in regards to Section 4(f) of the US Department of Transportation Act.

Specifically, we are requesting your concurrence that the "use" of land at Edward Zorinsky Recreation Area for the proposed 168th Street Improvements project would not adversely affect any protected activities, features, or attributes that make the properties eligible for Section 4(f) protection as defined in 23 CFR 774.17. The proposed project would impact approximately 4 acres of land by excavating approximately 11,000 cubic yards (cu yds) of fill material (i.e. soil) in order to maintain the flood storage capacity of Dam Site 18. Following excavation, these sites would be converted into permanent stormwater detention areas to improve the quality of runoff from the roadway before being released into Zorinsky Lake. Additional details on the requirements of Section 4(f) and a description of the proposed impacts are provided below.

# Section 4(f) Background

Section 4(f) of the *U.S. Department of Transportation Act of 1966* states that the FHWA may approve a transportation program or project requiring the use of publicly owned land of a public park, recreation area, or wildlife and waterfowl refuge of national, State, or local significance, or land of an historic site of national, State, or local significance (as determined by the Federal, State, or local officials having jurisdiction over the park, area, refuge, or site) *only if* 

- 1. There is no prudent and feasible alternative to the use of land.
- 2. The program or project includes all possible planning to minimize harm to the park, recreation area, wildlife and waterfowl refuge, or historic site resulting from the use.

A "use" of a section 4(f) resource can be permanent (i.e. when land is actually incorporated into the transportation facility), temporary (i.e. when land is temporarily used for construction purposes and then restored), or constructive (i.e. where there is no physical use of the property, yet the proximity of the impacts to a nearby or adjacent property are so great that they substantially impair the property's protected activities and features).

In order to qualify under Section 4(f) protection, a resource must meet the following criteria:

- Must be publicly owned;
- Must be open to the public;
- Major purpose must be for recreation; and
- Must be significant as a park or recreation area.

#### Edward Zorinsky Recreation Area, Zorinsky Lake Trail, and Zorinsky Lake

The property for Dam Site 18 is owned by the USACE. The Edward Zorinsky Recreation Area is managed by the City of Omaha, and is an overlay on top of the USACE owned land for Dam Site 18. Therefore, the recreation area boundaries are coincident with the property limits of the land owned by the Federal government. The recreation area totals 1,023 acres of land and water, with its boundaries generally extending from West Center Road at the northernmost limits to Rolling Ridge Road (north of Q Street) at its southernmost limits, and from 156th to 192nd Street. The west side of the recreation area (i.e. west of 168th Street) is primarily a mixture of moderately to heavily wooded land and open grassland areas, while the east side of the recreation is more heavily used for recreation and features more recreational facilities. The west side of the recreation area includes the western basin of Zorinsky Lake, the Zorinsky Lake Trail, a baseball complex, and two parking areas. The east side of the recreation area includes the main basin of Zorinsky Lake, an aquatic center, Bauermeister Prairie, three playgrounds, three soccer fields, the Zorinsky Lake Trail, a fishing dock, a boat ramp, three fishing jetties, picnic shelters, restroom facilities, and multiple parking areas.

The Zorinsky Lake Trail surrounds Zorinsky Lake for a total trail length of 7.4 miles. This trail also runs along both sides of 168th Street, and passes under the 168th Street bridge. The trail is generally split into an east and west side by 168th Street, but retains connectivity via the trail crossing under the 168th Street bridge. The 168th Street bridge also has a pedestrian crossing on the east side of the bridge which allows pedestrians and trail users to cross over Zorinsky Lake; there is not a pedestrian crossing on the west side of the bridge.

Boating is also a popular activity at the 255 acre lake; however, boats at Zorinsky Lake are restricted to 5 mph (no wake). Since it is a no wake lake, the primary recreational boating at Zorinsky Lake consists of canoeing, kayaking, and sailing, although fishing boats are often used on the lake as well. Boating primarily occurs in the east basin as it is larger, deeper, and more easily accessible than the west basin, and because the only boat ramp is located at the east basin. Boaters wanting to access the west basin

must either pass under the Zorinsky Lake Bridge or launch their boat from the shores of the west basin. For this reason, larger boats are generally more restricted to the east basin.

#### **Proposed Impacts**

For more details and explanations of the proposed impacts and mitigation commitments, please refer to the attached excerpt from the Draft Environmental Assessment, Section 3.7, Parks, Recreation Areas, and Trails (Section 4(f) Resources).

The underlying reason for the proposed impacts and excavation is to offset the placement of fill material for the reconstruction of 168th Street through Dam Site 18. This related action is exempt from Section 4(f) requirements because 168th Street was an existing Douglas County road when Dam Site 18 was originally built, and the USACE entered into an agreement with the county to allow them to make future improvements to the roadway. This agreement was subsequently transferred to the City of Omaha, and specifically grants a 250 foot wide easement for the maintenance, construction, and improvement of 168th Street through the land owned by the USACE. The Section 4(f) impacts described below occur outside this easement, or affect areas outside this easement, hence the request for your concurrence.

# Dam Site 18/Edward Zorinsky Recreation Area Impacts

The 168th Street Improvements project would require the placement of approximately 11,000 cu yds of fill material within the flood storage zone of Dam Site 18, in order to widen the road embankments to allow for a wider roadway and bridge as well as construct and reconfigure trails and sidewalks along 168th Street.

It is USACE Omaha District policy to have a balance of cut and fill, with no net loss of flood control storage on USACE reservoir lands. As such, USACE has requested the excavation of fill material from within the flood storage zone of Dam Site 18 (between 1110 mean sea level (msl) and 1128 msl) to offset the loss of flood storage capacity brought about by the 168th Street Improvements project.

Two excavation sites have been identified to meet the need to balance cut and fill and maintain the flood storage capacity at Dam Site 18. The excavation sites are located west of 168th Street at the northeast and southeast corners of the west basin of Zorinsky Lake. Figure 3.12 in the attached excerpt from the Draft EA illustrates the general location of the excavation sites. Excavating on the west side of 168th Street would avoid impacts to the more heavily used recreational facilities on the east side the roadway. Excavation would occur in upland areas above the existing ordinary high water mark (OHWM) of Zorinsky Lake and outside of wetlands to the maximum extent possible. The excavation would include the removal of approximately 11,000 cu yds of fill material from within the flood storage zone, which would offset the amount of fill needed to be placed in this zone as part of the 168th Street Improvements project. Excavation activities would also involve tree removal. The excavated material would be used

elsewhere on the project site if deemed suitable to meet the necessary fill requirements for the project. If the fill material is deemed unsuitable for project requirements, it would be hauled off-site. Upon completion, the excavation sites would be converted into stormwater detention areas, to improve the quality of the road runoff water before being released into Zorinsky Lake. Currently, storm water flows directly off the asphalt roadway, into roadside ditches, and empties into Zorinsky Lake with minimal filtration. The construction of these storm water detention areas will increase filtration, reduce sedimentation, and improve overall water quality in Zorinsky Lake.

# Zorinsky Lake Trail Impacts

The proposed project would widen and reconstruct the roadway and bridge through Zorinsky Lake and Recreation Area (Zorinsky Lake recreation area). The proposed project would also reconfigure existing segments of the Zorinsky Lake Trial adjacent to 168th Street and construct new segments of trail and sidewalk to improve pedestrian and bike mobility. Additionally, the proposed project would involve two excavation sites west of 168th Street at the northeast and southeast corners of the west basin of Zorinsky Lake. These construction activities would result in the need to temporarily close the Zorinsky Lake Trail. The proposed project would temporarily impact approximately one mile of the estimated 7.4-mile Zorinsky Lake Trail. Improvements to the Zorinsky Lake Trail include:

- Constructing a 10-foot-wide trail in place of the existing 8-foot-wide trail along the east and west sides of 168th Street through Zorinsky Recreation Area.
- Constructing a 7-foot-wide sidewalk for a west access connection to the bridge and constructing a 6-foot sidewalk on the west side of the bridge.
- Constructing a 12-foot-wide multi-use path on the east side of the bridge.
- Constructing sidewalks which provide connectivity from the north and south to the Zorinsky Lake Trail.
- Constructing a signalized at-grade crossing at the Zorinsky Lake South Access Road.

Upon project completion, the existing 10-foot-wide trails under the bridge on the north and south embankments would remain to provide connectivity between the east and west side of the trail. **Figure 3.12** in the attached excerpt from the Draft EA illustrates the temporary and permanent trail impacts.

#### Zorinsky Lake Impacts

The Proposed Alternative would have minor, temporary impacts to boaters at Zorinsky Lake. During construction activities on the Zorinsky Lake Bridge, boats would not be allowed to pass under the bridge for safety reasons, which would prevent boats from moving freely between the east and west basins of Zorinsky Lake. The boat ramp is located at the southeast corner of the east basin of the lake, so boat access to the main basin would not be impacted. Although

boaters would not be allowed to access the west basin via the bridge underpass, boating would still be allowed in the west basin. To access the west basin, boaters would be able to carry and launch their boat from the shorelines of the west basin. The closure of the bridge underpass would primarily impact larger boats as they would not be able to access the west basin; however, this is only a minor impact as the more utilized east basin of the lake would remain accessible throughout construction. The closure is anticipated to be in place for up to one year, with both projects taking approximately two years overall. The City's Parks, Recreation, and Public Property Department has been informed of the closure. They indicated that west basin is primarily used by fishermen, and that individuals would still be able to fish and launch small watercraft from the shores of the west basin.

# Measures to Minimize Harm

The two excavation sites were selected in consultation with the USACE and the City of Omaha Parks, Recreation, and Public Property Department, and avoid impacts to wetlands, active recreation facilities (i.e. trails, parking lots, sports fields), as well as heavily wooded or landscaped areas. In addition, the amount of excavation has been reduced from original estimates of nearly 40,000 cu yds, which would have been needed if the bridge over Zorinsky Lake would have been replaced. These avoidance and minimization efforts were made possible by the City of Omaha and the Nebraska Department of Roads agreeing to maintain an 8 foot clearance for the trails under 168th Street, instead of requiring 10 feet of clearance. In summary, the proposed project has included all possible planning to minimize harm to the recreation site. The existing trail crossing under 168th Street would remain open following construction and would have an 8 foot vertical clearance. Although the recommended clearance for trail crossings is 10 feet, meeting the recommended clearance would have resulted in the need to excavate upwards of 40,000 cubic yards (cu yds) of fill at Zorinsky Recreation Area; whereas utilizing the 8 foot minimum trail clearance results in approximately 11,000 cu yds of excavation. Utilizing the 8 foot clearance allows the trail to remain open following construction, and results in less excavation. The decision to maintain the 8 foot minimum vertical clearance for the trails under 168th Street was made in consultation with the City of Omaha Parks and Recreation Department and Nebraska Department of Roads.

A temporary at-grade crossing would be provided for trail users to maintain mobility between the east and west segments of the trail during construction. This temporary crossing would be located at the Zorinsky Lake North Access Road, and would be painted and signed during construction. Additionally, it is intended to have the signalized at-grade crossing at the Zorinsky Lake South Access Road completed prior to the closing of the trail under the bridge in order to maintain mobility between the east and west segments of the trail during construction. The signalized at-grade crossing would result in future improved mobility between the east and west segments upon completion of construction.

To minimize harm from the closure of boat access under the bridge, boats would be allowed to be put into the west basin using the parking lot on South Lake Access Road. The Parks Department indicated that providing a temporary boat ramp to mitigate the underpass closure was not desirable due to the

Mr. David Sobczyk 9-26-2017 Page 6 of 7

cost and additional impacts from constructing a temporary ramp, as well as the need to cross Zorinsky Lake Trail when launching boats from the ramp (Dennis Bryers, personal communication, October 19, 2016). The action of temporarily closing the bridge underpass to boaters would not adversely affect the activities, features, or attributes that make the property eligible for Section 4(f) protection.

In summary, the proposed project has included all possible planning to minimize harm to the recreation site.

#### Section 4(f) De Minimis Determination

The Edward Zorinsky Recreation Area is a public park used primarily for recreation. As such, the park qualifies for certain protections under Section 4(f) of the Department of Transportation Act. FHWA, in cooperation with the official with jurisdiction over the property, is responsible for making all decisions related to Section 4(f) compliance. FHWA may approve the use of a Section 4(f) resource if it is determined that, after taking into consideration public input, the use of the property, including any measure(s) to minimize harm (such as any avoidance, minimization, mitigation, or enhancement measures) committed to by the applicant will have a *de minimis* impact on the property (23 CFR 774.3(b)). 23 CFR 774.17 defines a *de minimis* impact for parks, recreation areas and wildlife and waterfowl refuges as one that will not adversely affect the features, attributes, or activities qualifying the property for protection under Section 4(f).

The excavation sites do not contain any active recreational features, and are in areas that are otherwise not generally used for recreation. The proposed excavation is necessary to maintain the flood storage capacity of Dam Site 18, and satisfies USACE requirements to balance cut and fill at reservoir projects. Although trees would be removed within the recreation area, they would be mitigated according to the City of Omaha Parks and Recreation Department mitigation policy and the *Green Streets Plan for Omaha* at an alternate location within the property. Additionally, the conversion of the excavation sites to storm water detention areas would improve water quality in Zorinsky Lake by reducing the amount of sediment and other pollutants entering the lake from the roadway runoff. Based upon the minor nature of the excavation in comparison to the overall property, as well as the water quality improvements to Zorinsky Lake, it appears that the 168th Street Improvements project would have no adverse effects and would qualify for a *de minimis* determination for the Edward Zorinsky Recreation Area.

The Zorinsky Lake Trail is a shared-use path designated primarily for recreation. As such, the Zorinsky Lake Trail qualifies for certain protections under Section 4(f). Based upon the impacts and improvements to the Zorinsky Lake Trail stated above, it appears that the 168th Street Improvements project would have no adverse effect and qualify for a *de minimis* determination for the Zorinsky Lake Trail.

Mr. David Sobczyk 9-26-2017 Page 7 of 7

Zorinsky Lake is a recreational waterway, used by boaters and anglers. As such, it qualifies for certain protections under Section 4(f). Based on the impacts and measures to minimize harm during construction as stated above, it appears that the 168th Street Improvements project would have no adverse effects and qualify for a *de minimis* determination for the lake itself.

A Public Hearing was held on May 11, 2017 and a public comment period for the Draft EA ran from April 26, 2017 to May 25, 2017. Comments received have been provided to your office electronically via email.

We would appreciate a response within 30 days. If you need any further information or wish to discuss the project, please contact me at 402-444-4191.

Sincerely,

Jon Meyer, City of Omaha Public Works

Responsible Charge

#### Concurrence

The City of Omaha Public Works Department is requesting the U.S. Army Corps of Engineers, as the Official with Jurisdiction over the Zorinsky Lake Recreation Area, Zorinsky Lake, and the Zorinsky Lake Trail, to concur that the proposed 168<sup>th</sup> Street Improvements Project would not adversely affect any protected activities, features, or attributes that make these properties eligible for Section 4(f) protection. Please acknowledge your concurrence by signing on the line below.

Official with Jurisdiction

Date

# **APPENDIX B**

PUBLIC HEARING - May 11, 2017 6:30-8:30 PM

# **ADVERTISING**

Official Advertising – Legal Notice of Public Hearing
Affidavit of Publication
NDOT and City of Omaha Websites
List of Agencies Notified

# **VENUE**

Floor Plan of Event Setup ADA Checklist

# **DISTRIBUTED MATERIALS**

Handout Distributed to the Public
Slides from the Formal Presentation
Open House Displays
Sample Comment Form

# **ATTENDANCE**

Sign-In Sheets Photos of Event

# CITY OF OMAHA NOTICE OF HIGHWAY PUBLIC HEARING

STPC-3811(1) and STPC-3811(2) 168th Street Improvements - Poppleton Avenue to Ehlers Street; CN 22209 and CN 22210

Thursday, May 11; 6:30 - 8:30 PM Russell Middle School, 5304 S. 172nd Street, Omaha, NE

The City of Omaha will hold a Public Hearing in an open house format regarding improvements to 168<sup>th</sup> Street from Poppleton Avenue to Ehlers Street (or more generally from Pacific Street to Q Street), in Omaha, Douglas County, Nebraska. The meeting will be held at Russell Middle School, on Thursday, May 11, 2017 and will include an Open House from 6:30-7:00 PM; a Formal Presentation from 7:00-7:30 PM; a Public Forum from 7:30-8:00 PM; and an Open House from 8:00-8:30.

The Public Hearing is being held to provide information to the public and receive input regarding the design and development of this project. Roadway and right-of way plans will be further developed after the Public Hearing. The public is invited to attend and present comments and questions on the proposed project. Current design information will be displayed and personnel from the City of Omaha will be present to answer questions and receive comments.

A Draft Environmental Assessment (DEA) has been prepared for this project in accordance with regulations of the National Environmental Policy Act (NEPA). The DEA will be made available for review at the Public Hearing, and will also be available for review for a 30 day comment period, beginning on April 26, 2017 and ending on May 26, 2017.

The proposed project is identified as *STPC-3811(1)* and *STPC 3811(2)* 168<sup>th</sup> *Street Improvements.* The proposed design would consist of re-constructing approximately 1.5 miles of 168<sup>th</sup> Street, starting at Ehlers Street and extending north to just south of Oak Street, and approximately 0.80 miles of 168<sup>th</sup> Street starting at Gold Street and extending north to Poppleton Avenue. The intersections of 168<sup>th</sup> and West Center Road, Pacific Street, and Q Street would not be affected. The bridge over Zorinsky Lake would be rehabilitated and widened to allow for four lanes of vehicular traffic with a sidewalk on one side and a trail on the other. Federal funds would be used for the project, and the Federal Highway Administration (FHWA) is the lead federal agency

The purpose of this project is to improve local and regional mobility by enhancing the vehicular transportation system and improving connectivity, reducing driver delays, and improving pedestrian accessibility along the 168<sup>th</sup> Street corridor. The project is needed due to insufficient roadway capacity, inadequate bridge conditions, discontinuity with adjacent roadways and intersections, and inadequate pedestrian facilities within the corridor.

The proposed project would remove and re-construct the existing two-lane asphalt roadways to four-lane concrete roadways with raised medians. Additional auxiliary lanes would be added to accommodate turning movements and to increase the traffic capacity of the roadways. Construction is anticipated to begin in 2020, and would continue through 2021. Additional project information will be available at the Public Hearing.

Other proposed features of the project include constructing new ADA compliant sidewalks and shared use paths, making traffic signal improvements, constructing noise walls and retaining walls, temporary impacts to fences and landscaping, re-location of utilities, and the replacement or extension of stormwater culverts.

The current designs will require the acquisition of new right-of-way (ROW), permanent maintenance easements, and temporary construction easements throughout the project area.

There would be minor impacts to recreational properties as part of this project. These impacts are being considered under Section 4(f) of the Department of Transportation Act, and require public review prior to being approved. Specifically, these impacts include temporary access restrictions to the Zorinsky Lake Trail, the lake itself, the passive recreational grassland areas, as well as active recreation areas such as shelters and baseball fields, as well as a minor use of land from Pinewood Park for the re-construction of a culvert and to raise the road grade. These impacts have been considered by the City of Omaha Parks and Recreation Department and the United States Corps of Engineers, but also require public consideration.

Raising the roadway would have minor impacts to the Dam Site 18 (Zorinsky Lake) flood storage capacity, which would be offset by excavation of two areas on the west side of 168<sup>th</sup> Street, both north and south of the lake itself. These areas would be converted into permanent stormwater detention basins, and would treat stormwater runoff from the roadway before entering Zorinsky Lake.

Impacts to Lakeside Hospital have been considered and coordination has taken place with the hospital and emergency service providers, including the Omaha Fire Department. Measures will be taken to direct traffic and minimize impacts to the public accessing the hospital.

The Public Hearing is set up such that participants can gather as much information as they desire and leave as they wish. The "Open House" portions of the hearing will allow the public to gather pertinent information about the project and speak one-on-one with project personnel. The "Formal Presentation" portion of the hearing will include a prepared presentation with maps and other information about the project so that all participants receive the same basic project information. The "Public Forum" will allow individuals to express their opinions to all assembled and to hear other participants' comments and opinions. Comments will be recorded at the hearing, and will also be accepted for 15 days following the hearing, or until May 26, 2017.

The City of Omaha will make every reasonable accommodation to provide an accessible meeting facility for all persons. Appropriate provisions for the hearing or visually challenged, or for persons with limited English proficiency (LEP) will be made if the City of Omaha is notified by May 4, 2017. Requests for accommodations, inquiries, and public comments should be submitted to:

Jon Meyer
Design Division, Omaha Public Works Department
1819 Farnam St, Suite 604
Omaha, NE 68183
402-444-4191, Jon.Meyer@cityofomaha.org

The DEA will be available for review at the following locations:

- City of Omaha Public Works, 1819 Farnam Street, 6th Floor, Omaha, NE
- City of Omaha Equipment Maintenance, 5225 Dayton St, Omaha, NE
- Millard Library, 13214 Westwood Lane, Omaha, NE
- NDOR District 2 Office, 108th Street, Omaha, NE
- NDOR Headquarters, 1500 Highway 2, Lincoln, NE
- FHWA Nebraska Division, 100 Centennial Mall North, Lincoln, NE

For more information, or to review the DEA, visit https://publicworks.cityofomaha.org/public-works-projects and click on "168th Street Poppleton to Ehlers"

# CITY OF OMAHA NOTICE OF HIGHWAY PUBLIC HEARING

STPC-3811(1) and STPC-3811(2) 168th Street Improvements Poppleton Avenue to Ehlers Street; CN 22209 and CN 22210

# Thursday, May 11; 6:30-8:30 PM Russell Middle School, 5304 S. 172nd Street, Omaha, NE

The City of Quaha will hold a Public Hearing in an open hous? formal regarding improvements to 168° Street from Poppleton Avenuelton.

Efters Street for more generally from Patin Street to Q Street). In Omaha, Douglas County, Nebraska. The meeting will be held at Russell Middle School, on Thursday, MBy 11, 2017 and Will Include an Open House from 5.30.7:00 PM. a Formal Presentation from 7.00.7:30 PM. Bublic Forum from 7.30-8:00 PM, and an Open House from 8.00'8:30!

The Public Hearing is being held to provide Information to the public and receive input regarding the being and development of this project. Rigadway and righted Way/plans will be further developed after the Public Hearing! The public leinvited to stand and present comments and questions on the proposed project. Current design information will be displayed and personnel from the city of organa will be present to answer questions and receive comments.

and questions on the proposed project system expansions to answer questions and receive promises. It is not the project of answer questions and receive promises to answer questions and receive promises.

A Draft Environmental Assessment (Deal) has been prepared for this project in accordance with regulations of the National Environmental Policy Activities of the National Environmental Policy Activities of the Public Hearing and will also be evaluable for review for a 30 day, comparing project beginning on April 25, 2013 and ending on May 26, 2017.

A project of the Public Project Science of the Publ

The proposed project is identified as STRC 3811(2) and STRC 3811(2) 165°. Speech improvements: The proposed design would consist of reconstructions approximately 1.5 mile of 165°. Street, starting at their street and actional or notifical use south of Oak Street, starting at their street and actional or notifical use south of Oak Street, starting at their street and action of oak of the street and street and street and street and street and other or opening of the street and of oak of the street and oak of the street of the street of oak of the street of the street of oak of the street of th

The proposed requires of the project mound in the project mound in the proposed requires the project mound in the

These would be minor, impacts to recreating a properties as our of this project. These thinders are being considered under Section 4(f) of the Dispartment of Enrisportation Acts and require public review profit to Brift approver. Sec fit Silv, the silmages include temporary access restrictions to the Zonna's about 11 km law law, the past view recreations are said areas, as well as enter earth are section are such as their and pasted in the state of the section of a curver and to pick the region and past past the section of a curver and to pick the region are the britted States Corpold Fig. 1.

Rating the readure would have minor impacts to the Dam's temporary takes and Recreation Department the United States Corpold Fig. 1.

Rating the readure would have minor impacts to the Dam's temporary law of the section of two areas on the west did not set of 1685. Street, but month and souther the last less are appropriately which would be Office by excave the of 1685. Street, but month and souther the last less areas would be converted into permanent, for mwater determine basins, and would treat from which and souther the last less areas are provided to the section of two areas on the west did not 1685. Street, but month and souther the last less areas are such as a section of the past past in minor manages. The provided and conditions the following the converted into permanent, for mwater determine basins, and would treat from which is also the provided and conditions the office of the past in minor manages will be accepted for the past in minor manages. Will be facen to direct from and minor impacts to the public past permanent information as the project per conditions the permanent section of the pearing will allow the public or gather permanent information as the project per conditions the pearing will allow the public or gather permanent information as the project per conditions to the pearing will allow the public or gather permanent information as the project per conditions to the pearing will allow the public or

15 day; following the hearing, occurs May 26, 2017:

The City of Omaha will make every reasonable accommodation to provide an accessible meeting facility for all persons. Appropriate provisions for the hearing or visually, challenged or to persons with limited english proficiency, (EEP), will be made if the City of Omaha is notified by May 4, 2017, Requests for accommodations, inquiries, and public comments should be submitted to the City of Omaha is notified by May 4, 2017, Requests for accommodations, inquiries, and public comments should be submitted to a commodation of the comments of the commen

The DEA will be available for review at the following locations (V

- City of Omaha Public Works, 1819 Farram Street, 6th Floot, Omaha, NEL Gity of Omaha, requiring net Maintenance, \$225 Dayton St, Omaha, NE Millard Library, 13214 Westwood Lane, Omaha, NE NDOR District, 2007 Georgia (1981) Street, Omaha, NE NDOR Headquarters, 1500 Highway 21, Unicoln, NE FHWA Nebraska Division, 100 Centennial Mali North, Lincoln, NE

	<b>2.86年 加热社 各种的基础</b>
	interviews and swell fire
	。2011年2月2日 美国
	DOLLAR CONTRACTOR
ERISTRIA CHIDOS	
ationed solvate builds	

tion, or to review the DEA; visit https://publicworks.cityofomaha.org/public-works-projects and click on "168" Street For more information, or to review the DEA; visit https://publicum.ass.com/ Poppleton to Ehlers'

# Proof of publication

# **AFFIDAVIT**

State of Nebraska, County of Douglas, ss:

Melissa Miller, being duly sworn, deposes and says that she is an employee of The Omaha World-Herald, a legal daily newspaper printed and published in the county of Douglas and State of Nebraska, and of general circulation in the Counties of Douglas, and Sarpy and State of Nebraska, and that the attached printed notice was published in the said newspaper on the 26 day of April, 2017, and that said newspaper is a legal newspaper under the statutes of the State of Nebraska. The above facts are within my personal knowledge. The Omaha World-Herald has an average circulation of 98,963 Daily and 123,540 Sunday, in 2017.

(Signed) Miller	Title: Account Executive
-----------------	--------------------------

Subscribed in my presence and sworn to before me this 26 day of April, 2017.

Notary Public GENERAL NOTARY - State of Nebraska

SARA G FINDLEY My Comm. Exp. May 27, 2019

TRAVEL ~

ABOUT ~

# ENVIRONMENTAL DOCUMENTS FOR NDOT PROJECTS

Home | Projects | Environmental Section | Publications & Downloadables | Environmental Documents For NDOT Projects

# Environmental Assessments/Environmental Impact Statements

#### 168th Street Improvements - Poppleton Avenue to Ehlers Street

Project #: STPC-3811(1) & STPC-3811(2)

Control #: 22209 & 22210

#### Documents:

- · Draft Environmental Assessment
- · Appendices

#### **Submit Comments**

#### Kearney East Bypass

Project #: STP-IM-STPN-TMT-10-2-(114)

Control #: 42103A (A,B,C)

- · LB84 Designations:
  - A = Phase 1 (not on LB84)
  - □ B = Phase 2 LB84
  - · C = Phase 3 LB84

#### Documents:

- · 404 Permit Application
- . Finding of No Significant Impact (FONSI)
- · Environmental Assessment
- · Technical Appendix for Environmental Assessment

#### Columbus East Viaduct | Approved 10/14/2016

Project #: RRZ-71-(33)

Control #: 32190

#### Documents:

· Draft Environmental Assessment

#### US Highway 75 Plattsmouth to Bellevue

Project #: 2007-00796-WEH

Control #: N/A

#### Documents:

- · 2003-10140-WEH (U.S. 34 Bellevue Bridge)
  - · Oreapolis Site Development Wetland Mitigation Plan Aug 2011
- · USACE Public Notice (2007-00796-WEH) ATTACHMENTS
  - Section 404 Permit Application
- · Attachments A
  - Bridge Plan
  - Roadway Plans
- Attachments C
  - Avoidance Memo 6th Street Connector
  - Avoidance Memo Fairview Road Interchange
  - · Avoidance Memo Platteview Interchange
  - Avoidance Memo Webster Boulevard Haswell Drive



# OPW 50417 & 51016 - 168th Street Poppleton to Ehlers

DRAFT ENVIRONMENTAL ASSESSMENT (DEA) PUBLIC HEARING RESOURCES

# Draft Environmental Assessment (DEA)

A Draft Environmental Assessment (DEA) has been prepared for this project in accordance with regulations of the National Environmental Policy Act (NEPA). The DEA will be made available for review at the Public Hearing, and will also be available for review for a 30 day comment period, beginning on April 26, 2017 and ending on May 26, 2017.

Public comment forms should be submitted to:

Jon Meyer

Design Division, Omaha Public Works Department

1819 Farnam St, Suite 604

Omaha, NE 68183

402-444-4191, Jon.Meyer@cityofomaha.org

Lebth Street draft ea february 2017 appendix A-F-PDF (3062X)	KRISTA K. WASSENAAR (PWKS), APR 25, 2017; 11-10 AM	VI	1
168TH STREET DRAFT EA FEBRUARY 2017 APPENDIX G PDF (20182K)	KRISTA K. WASSENAAR (PWKS), APR 25, 2017, 11:10 AM	V.1	+
188TH STREET DRAFT EA FEBRUARY 2017 APPENDIX H-LPDF (E027K)	KRISTA K. WASSENAAR (PWKS), APR 25, 2017, 11:11 AM	V.1	
▶ 168TH STREET DRAFT EA FEBRUARY 2017 PDF (13979K)	KRISTA K. WASSENAAR (PWKS), APR 25, 2017, 11:10 AM	V.1	4

#### Comments

You do not have permission to add comments.

Sign in Recent Site Activity Report Abuse Print Page Powered by Google Sites

The following agencies and stakeholders were e-mailed on May 2, 2017 a public notice and notified of the public hearing for the STPC-3811(1) and STPC-3811(2) 168<sup>th</sup> Street Improvements – Poppleton Avenue to Ehlers Street; CN 2209 and CN 22210:

Brooke Stansberry – U.S. Fish and Wildlife Service, Fish and Wildlife Biologist

brooke\_stansberry@fws.gov

Carey Grell – Nebraska Game and Parks Commission, Environmental Analyst

carey.grell@nebraska.gov

Dionne Gioia – ISDA – APHIS Wildlife Services, Nebraska

dionne.m.gioia@aphis.usda.gov

Gordon "Jeff" Fassett – Department of Natural Resources – Director

jeff.fassett@nebraska.gov

Eliodora Chamberlain – U.S. Environmental Protection Agency, Section 404 Region 7

chamberlain.eliodora@epa.gov

Lance Foster – Iowa Tribe of Kansas and Nebraska Tribal Historic Preservation Officer

Ifoster@iowas.org

Robert Parker – Nebraska Department of Environmental Quality

Robert.parker@nebraska.gov

John Moeschen – U.S. Army Corps of Engineers, Manager

john.l.moeschen@usace.army.mil

Laura Banker – U.S. Army Corps of Engineers

Laura.Banker@usace.army.mil

Angela Pletka – U.S. Army Corps of Engineers – Missouri River Project

Angela.Pletka@usace.army.mil

Michelle Koch – Nebraska Game and Parks Commission, Fish and Wildlife Specialist

michelle.koch@nebraska.gov

Frank Albrecht – Nebraska Game and Parks Commission

frank.albrecht@nebraska.gov

Ted LaGrange - Nebraska Game and Parks Commission, Wildlife Division Administrator

ted.lagrange@nebraska.gov

Jill Dolberg – Nebraska State Historical Society, Interim Deputy State Historic Preservation Officer

jill.dolberg@nebraska.gov

Rob Bozell – Nebraska State Historical Society, Archeologist

rob.bozell@nebraska.gov

Shane Tucker - University of Nebraska at Lincoln - Highway Paleontologist and Preparator -

shanetuc@unlserve.unl.edu

Dee Phan - Federal Transit Administration, Environmental Protection Specialist

dee.phan@dot.gov

Allison Zach – Nebraska Invasive Species Program Coordinator

azach3@unl.edu

Reggie Robinson – U.S. Department of Housing and Urban Development, Senior Management Analyst

Reggie.d.robinson@hud.gov

Earl Redrick - U.S. Department of Housing and Urban Development, Field Office Director

earl.e.redrick@hud.gov

Camas Steuter - Nebraska Health and Human Services, Service Area Administrator

Camas.Steuter@nebraska.gov

Larry Johnson – Nebraska Trucking Association, President

ljohnson@nebtrucking.com

Rebecca Valdez – Urban League of Nebraska, Director of Presidential Operations

rebecca.valdez@urbanleagueneb.org

Leon Milobar – Nebraska Small Business Administration

Leon.milobar@sba.gov

Curt Simon – Omaha Metro Transit, Executive Director

csimon@ometro.com

Greg Youell – MAPA, Executive Director

gyouell@mapacog.org

Mike Helgerson – MAPA, Transportation & Data Manager

mhelgerson@mapacog.org

Aimee Melton – City of Omaha, Omaha City Council

aimee.melton@cityofomaha.org

Carrie Murphy – City of Omaha, Mayor's Staff

carrie.murphy@cityofomaha.org

Marlin Petermann – Papio-Missouri Natural Resource District, Assistant General Manager mpetermann@papionrd.org

Trina Westman – City of Omaha, Landmarks Heritage Preservation Commission Administrator trina.westman@cityofomaha.org

Julie Ward – Nebraska Department of Education

Julie.L.Ward@nebraska.gov

Adi M. Pour – Douglas County Health Department, Health Director

Adi.pour@douglascounty-ne.gov

#### **HOAs**

Leawood Southwest HOA

Carol Copeland (402)333-1521

Cjc9508@gmail.com

**Armbrust Acres HOA** 

Armbrust.voice@gmail.com

Lake Shore HOA

Susan Lambrecht PO Box 45116

Omaha, NE 68145

Western Trails/Hidden Ridge HOA

Tom Kaspar (402)330-2141

tvkscout@cox.net

Bay Shores HOA

BJ Skar, President

16751 K Circle

Omaha, NE 61835

Pacific Heights Improvement Association

#### Prairie Point

(402)502-2273 Whitney Shipley, President 16607 Riggs St Omaha, NE 68135 Prairiepointeomaha@gmail.com

# Autumn Ridge

Lakeside Hills

# **South Shores**

(402)896-9146 Al Williams, President 4817 S 167<sup>th</sup> Street Omaha, NE 68135 Fenger3000@aol.com

#### The Pointe

Wayne Graham, President 16902 H Cir. Omaha, NE 68135

Legacy

#### Schools

# Millard School District

Jim Sutfin – Millard School District, Superintendent <a href="mailto:jsutfin@mpsomaha.org">jsutfin@mpsomaha.org</a>

- Russell Middle School

Teresa Perkins, Principal Tqperkins@mpsomaha.org

- Millard West High School

Greg Tiemann, Principal

getiemann@mpsomaha.org

- Sterling Morton Elementary

(402)715-1290

Julie Bergstrom, Principal

1805 S. 160<sup>th</sup> Street

Omaha, NE 68130

- Ackerman Elementary

Mr. Hanlon, Principal

Jrhanlon@mpsomaha.org

- Rohwer Elementary School

(402)715-6225

Nicole Burton, Principal

17701 F Street

Omaha, NE 68135

Willowdale Elementary

(402)715-8280

Amanda Wharton-Hunt – Willowdale Elementary School, Principal

16901 P Street

Omaha, NE 68135

# **Elkhorn School District**

Steve Baker – Elkhorn School District Superintendent

20650 Glenn Street Elkhorn, NE 68022 (402)289-2579

http://www.elkhornweb.org/about/staff/central-office-staff/

- Spring Ridge Elementary

Laurinda Petersen – Spring Ridge Principal

17830 Shadow Ridge Drive

Omaha, NE 68130

(402)637-0204

http://www.elkhornweb.org/about/staff/central-office-staff/

# Skutt High School

Rob Meyers, Principal

RobMeyers@skuttcatholic.com

St. Stephen the Martyr Elementary

Debi Fairfield, Administrative Assistant

d.fairfield@stephen.org

# **Churches**

St. Stephen the Martyr

Debi Fairfield, Administrative Assistant

d.fairfield@stephen.org

St. Thomas Lutheran Church

Pastor David Nordstrand

17007 Q Street

Omaha, NE 68135

Hope Presbyterian

5220 S 159<sup>th</sup> Ave

Omaha, NE 68135

Living Hope Lutheran Church

Pastor.LivingHopeOmaha@gmail.com

Community Covenant Church

15770 Q St

Omaha, NE 68135

Good Shepherd Baptist Church 16909 Pacific Street Omaha, NE 68118

Faithful Shepherd Presbyterian

fspresby@omhcoxmail.com

# City

Omaha Fire and Rescue (402)444-5702 Dan Olsen, Fire Chief 1516 Jackson Street Omaha, NE 68102

Omaha Police Department

505 South 15<sup>th</sup> St Omaha, NE 68102 (402)444-5600

Douglas County Sheriff's Office 3601 N. 156<sup>th</sup> Street Omaha, NE 68116

(402)444-6641

# **Medical**

Lakeside Surgery Center
17030 Lakeside Hills Plaza Suite 110
Omaha, NE 68130
<a href="https://www.chihealth.com/ContactUs">https://www.chihealth.com/ContactUs</a>
Internal Email Service

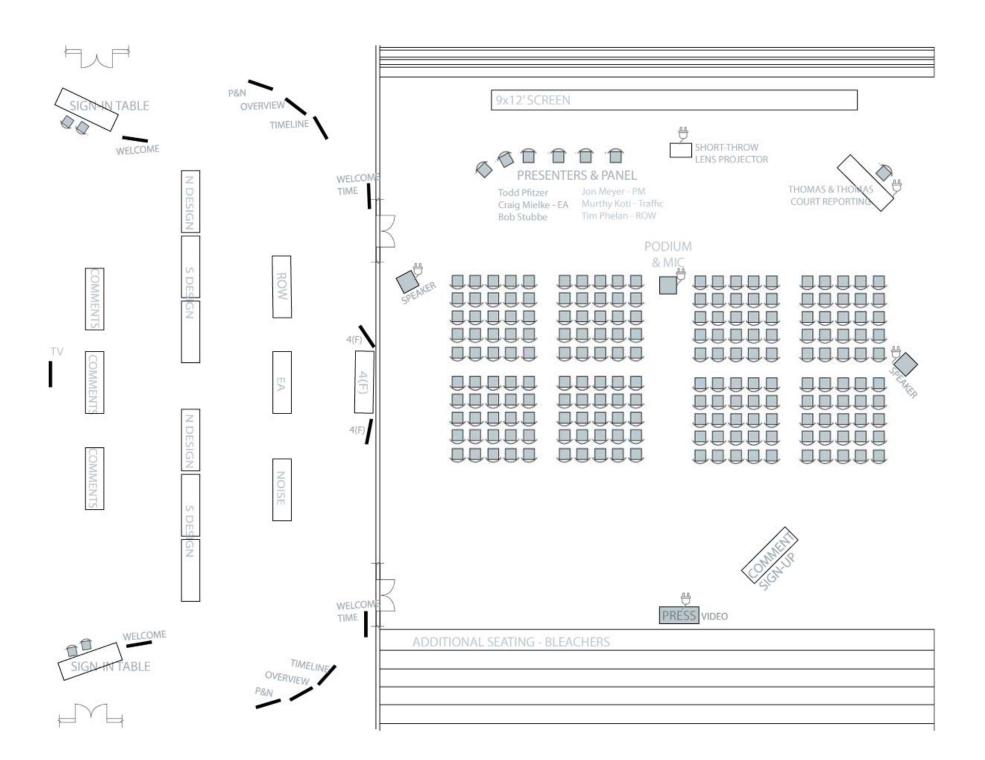
Alegent Health Lakeside Hospital 16901 Lakeside Hills Ct. Omaha, NE 68130 (402)717-8000

HRC Medical Center Omaha 17021 Lakeside Hills Plaza Suite 200' Omaha, NE 68130

Alegent Creighton Health 17201 Wright Street, Suite 101 Omaha, NE 68130

# **Businesses and Properties**

Heritage at Legacy 2961 S 169<sup>th</sup> Plaza Omaha, NE 68130



# **NDOT Public Involvement**

# ADA Accessibility Checklist

Event: Public Hearing--Open House

168th Street

STPC-3811(1) and STPC-3811(2) | CN 22209

Date: May 11, 2017

Time: 6:30-8:30 PM

Venue: Russel Middle School, Omaha, NE

	volue: Traces Middle Collect, Chaire	^,		
Element	Accommodation Area	Yes	No	N/A
<u>Transportation</u>	Is the facility/meeting location accessible by public transportation?			
	If yes, is public transportation available at the time of the meeting/training?			
<u>Evacuation</u>	Do you know the emergency evacuation plans for the meeting/training location?			
<u>Parking</u>	Does the building have accessible (handicap) parking spaces?			
	If yes, are they at least 8' wide and have 5' aisles next to them?			
<u>Sidewalk</u>	Are there unobstructed curb ramps leading to the sidewalk (walkway)?	$\boxtimes$		
<u>Walkway</u>	Is there a walkway from the parking lot to the building, at least 36" wide?	$\boxtimes$		
	Does the walkway have a stable and firm surface?	$\boxtimes$		
	If the accessible route is different from the primary route to and through the building, can you post signs with the wheelchair symbol that slow the route?			
	Is the walkway level and free of steps?	$\boxtimes$		
	If no, is there a ramp at least 36" wide?			
	If there is a ramp, does it have a gentle slop (1" rise to 12" length)	? 🗌		$\boxtimes$
Entrance/Doors	Is the door at least 36" wide (wide enough for a wheelchair)?	$\boxtimes$		
	Can the hardware be operated with one hand (level, push plate, etc.) with minimum of twisting or grasping?			
	Are the handles low enough to reach (maximum 48" high)?	$\boxtimes$		
	Can the door be pushed open easily?	$\boxtimes$		
	Is the threshold no more than ½" high and beveled?	$\boxtimes$		
	When a vestibule, is there a minimum of 48" between the sets of doors?			

Element	Accommodation Area	Yes	No	N/A
Floors	Are the floors hard and not slippery?	$\boxtimes$		
	Is there a floor mat to dry feet and crutch tips to prevent slipping?			
Corridors	Is there a 36" corridor, from the entrance to where the meeting/training is held?			
	Is the path free of objects projecting 4" maximum into the corridor?			
<u>Elevators</u>	Is there an elevator in the facility where the meeting/ training is located?			
	If yes, is it a working one that is large enough for a wheelchair?			$\boxtimes$
	Are the controls within reach (maximum 48")?			$\boxtimes$
	Do the controls have Braille?			$\boxtimes$
	Is there an audible signal ringing at each floor?			$\boxtimes$
	Is there an audible two-way emergency communication system in the elevator?			
Meeting/Training Rooms	Is there enough clearance around the table for a wheelchair to move?	$\boxtimes$		
	Can the wheelchair pull under the edge of the table to sit close?	$\boxtimes$		
Restrooms	Is there a wide, accessible path to the restroom?	$\boxtimes$		
	Is there a toilet stall wide enough that a wheelchair can enter and close the door behind? Interior space to turn around?			
	Is the water closet (toilet) 17-19 inches high to the rim?	$\boxtimes$		
	Can the wheelchair roll under the sink (29" to the bottom)?			
	Can the faucets be reached and turned on easily?			
	Are the dispensers (soap, towel, etc.) reachable (maximum 48" high)?			
	Is there a mirror at an accessible height (bottom of the mirror 44" above the floor)?			
Fire Alarms	Are there flash fire alarm signals in the building, in the meeting/ training room?			
<u>Signage</u>	Is there Braille text in the signage at the facility?	$\boxtimes$		
Signa	ture			

Date

# **Questions & Answers** 168th Street Improvements

# **168th Street Improvements**Poppleton Avenue to Ehlers Street | Omaha, NE





STPC-3811(1) and STPC-3811(2) | CN 22209 and CN 22210

Public Hearing | Thursday, May 11, 2017

Russell Middle School | Omaha, NE 68135



#### **Q** - When will the project be constructed? Will it be phased?

A - Construction is anticipated to begin in 2020, and would continue through 2021. Some utility work may begin ahead of this time. Construction will be done in phases allowing for limited disruptions to vehicular and trail access. Right-of-Way is scheduled to be acquired in late 2018 and 2019.

#### **Q** - What happens if my driveway or side street is being affected by construction?

A - Driveways being reconstructed in place will be done in phases allowing for vehicular access at all times. These individuals would be contacted directly to address timing and access concerns.

#### **Q** - How will school traffic (vehicular and pedestrian) be affected during construction?

A - Pedestrian crossings on 168th street will be maintained at all times, specifically near Ehlers Street and Oak Street. No barriers or equipment will be staged on the crossings. The City will maintain the 25mph School Zone on 168th Street for Willowdale Elementary School and will also allow adequate pedestrian crossing times. Vehicular access to Willowdale Elementary School at P Street will be maintained at all times while school is in session.

#### **Q** -Will there be new sidewalks/trails?

A - New sidewalks would be added where none exist now to improve accessibility and mobility.

#### **Q** -How much Right-of-Way (ROW) will be needed?

A - ROW impacts will be minimized through the use of retaining walls, to reduce grading on adjacent property. Impacts to trees, fencing and landscaping on private property will be mitigated by compensating the owners through the acquisition process. A revegetation plan for impacted ROW would be submitted to the United States Corps of Engineers. ROW impacts would vary from property to property. Please visit the Right of Way table to see what impacts, if any, your property may have.

#### **Q**-What's the difference between a temporary construction easement and a permanent easement?

**A** - A **Temporary Easement** allows the contractor to temporarily make use of your property during the construction project. Your property would be restored upon completion of the project. A **Permanent Easement** is often needed for subsurface rights such as wall footings or sewers. The property owner can still enjoy the surface. Visit the Right of Way table for more information.

#### **Q** - Will I be paid for the use of my land?

A - Yes. Property rights would be appraised, and an offer for fair market value would be paid to you. All provisions outlined in the Uniform Act and NDOR's Right-of-Way. Manual would be followed in the Right-of-Way process.

#### **Q** - How will my fence/sprinkler/landscaping/yard be affected?

A - Fences would be replaced in accordance with NDOR's Right-of-Way Manual which requires compensation for impacted fences, sprinklers, and landscaping located on private property. These items will be addressed during the ROW acquisition process. Also there will be coordination between the contractor and homeowners for unforeseen impacts. If you have a fence, a temporary fence would be installed during construction. Typically this would be a four-foot-tall chain link fence. If you have a pet or another reason to have a specific fence type installed (i.e. pool or day care) then the City would discuss that with you prior to construction.

#### **Q** - Will a noise wall be constructed along my property? How tall will it be? What will it look like?

A - Ten noise walls would be constructed along this project. The locations are shown on maps at the noise wall station, and the noise report is available for review. Walls range in height from 6-feet to 18-feet tall. Noise walls would be constructed of similar materials on recent projects. The street side would be stained, and the back side would be left unfinished. Please visit the noise wall station for more information

#### **Q** - What is the project cost? Who pays for it?

A - The estimated project cost is \$15.2 million. The cost would be shared by federal and local funds. The federal portion is 80% and the local portion is 20%, which would be paid by the City.

#### Q - Why is 168th Street South of Pacific being constructed after the 168th St project from W Dodge Rd to W Maple Rd?

A - The City of Omaha is working with the Nebraska Department of Roads and Federal Highway to get the required environmental approvals for the 168th St project south of Pacific St to Q St. At this time construction is estimated to start at the earliest in 2019. The 168th St project from W Dodge Rd to Bedford Ave is a locally funded project that is required to be completed prior to 2020 for future detour traffic routing due to construction in NW Omaha.

**Purpose** To improve local and regional mobility by:



Enhancing the local and regional vehicular transportation system and improving connectivity.



Reducina driver delays. accessibility.

Improving pedestrian

**Need** The Project is needed because of the insufficient roadway capacity, inadequate bridge conditions, discontinuity with adjacent roadways and intersections, and inadequate pedestrian facilities within the corridor.

The project is also intended to support local and regional goals and objectives of the City of Omaha and MAPA.

**Project Overview** Because of increasing traffic volumes, 168th Street's existing two-lane rural street will be upgraded to a four-lane urban street with turn lanes, curbs and gutters.

#### **The Project Includes:**

- » Installing drainage facilities and reconstructing water and wastewater mains and private utility lines
- » Constructing concrete pavement, bike paths, sidewalks, and curb ramps
- » Installing a new traffic signal, street lighting, and communications infrastructure
- » Building retaining walls and noise walls
- » Reconstructing adjacent roads to match with the improvements
- » Rehabilitating and widening the bridge over Zorinsky Lake
- » Erosion control and water quality basins

#### **Project Vicinity**



**Project Contact** Jon Meyer | City of Omaha 402.444.4191 jon.meyer@cityofomaha.org

**Public Hearing | Thursday, May 11, 2017**STPC-3811(1) and STPC-3811(2) | CN 22209 and CN 22210

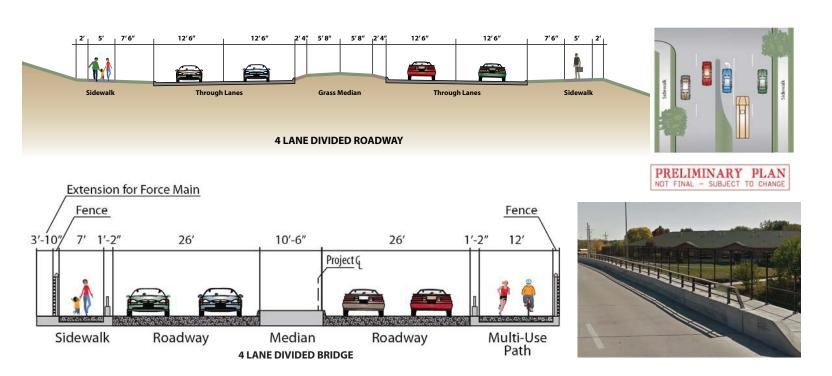




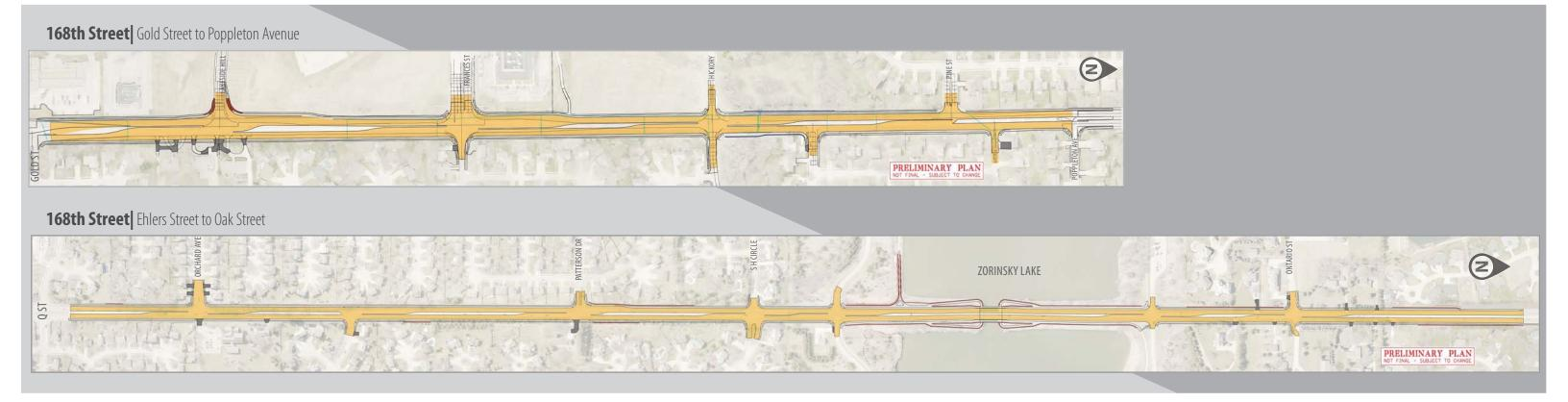


**Typical Sections** These illustrations represent what portions of the project might look like after the improvements are completed

#### **Proposed Project Timeline**









6:30 7-8 8-8:30 Open House Presentation & Q&A Open House

Good evening and welcome to the Public Hearing for the 168th Street Improvements, Poppleton Avenue to Ehlers Street project. My name is Todd Pfitzer. I am the City of Omaha Engineer.

This project is actually two projects combined, which are identified as project numbers STPC-3811(1) and STPC-3811(2). Due to the involvement of federal funding on these projects, a Draft Environmental Assessment has been prepared, which is available for public review. Tonight's Public Hearing serves two purposes: first, as a required component of the environmental process, and second, as an opportunity to present updated design and schedule information about the project.

The Hearing will follow the format outlined on the slide above.

We hope you had an opportunity

pose questions to the panel that will

be officially recorded, and responded to in the Final Environmental Assessment. Following the public

forum, you will have an opportunity

to visit with project representatives

the room. These topics include:

about specific topics at tables around

to view some of the displays on your way in; you will have another opportunity at the end of the presentation. Following the formal presentation, there will be a public forum for you to voice opinions and

#### **WELCOME**

**Todd Pfitzer**City of Omaha Engineer

**Bob Stubbe**City of Omaha
Public Works Director

**Jon Meyer** Project Manager

Murthy Koti Traffic Engineer

**Tim Phelan** Right-of-Way Coordinator



**ENGINEERING & DESIGN** 



**SECTION 4(F) / PARKS / TRAILS** 



**ENVIRONMENTAL ASSESSMENT** 



RIGHT-OF-WAY



**NOISE IMPACTS** 







Engineering Design; Trails, Parks, and Recreation; the Environmental Assessment; Right-of-Way; and Noise.

I am joined by several other City of Omaha staff, including Bob Stubbe, City of Omaha Public Works Director; Jon Meyer, the Project Manager with the City of Omaha Public Works Department; Murthy Koti, the City of Omaha Traffic Engineer; Tim Phelan, Right-of-Way Coordinator for the City of Omaha; and several other representatives from NDOR, the City of Omaha, FHWA, and the consultant

team. These individuals will be available following this presentation

to answer your questions.

**168**<sup>TH</sup> **STREET IMPROVEMENTS** | City of Omaha

#### **COMMENTS**





Written comments will be responded to in the final **Environmental** Assessment Document



Please sign in at the back table to make a public comment following the presentation



NEBRASKA

We encourage you to take a comment sheet and write your comments down, even if you don't come up to the microphone. Your concerns will be responded to by the City and included in the Final EA. This is the best way to have your concerns heard and responded to. If you do plan to make a public comment during the forum, we would ask that you sign in at the back table prior to approaching the microphone, so we are able to properly record your name, as well as gauge how many commenters there will be for the allotted time available. (Point to the table and have the sign-in person identify themselves)

I am also joined tonight by Craig Mielke, an environmental scientist with Alfred Benesch & Company, the consultant hired to prepare the Draft EA. The City of Omaha has prepared the Preliminary Engineering Plans. Craig will be presenting some of the results of the Draft EA and information regarding the proposed project.

**168**<sup>TH</sup> **STREET IMPROVEMENTS** | City of Omaha

#### **PROJECT LOCATION**







**168**<sup>TH</sup> **STREET IMPROVEMENTS** | City of Omaha

Thank you Todd. Good evening, as Todd said, my name is Craig Mielke, and I am the Project Manager for the **Environmental Assessment portion** of this project. I am going to present the findings of the Draft EA, and provide some more information about the proposed project, and then turn it back over to Todd to provide details on funding, timing, and next steps.

As mentioned, this project is actually two projects combined; 168th Street from just north of Q Street to south of West Center Road, and from just north of West Center Road to south of Pacific Street. The project crosses Zorinsky Lake and Edward Zorinsky Recreation Area, which is property owned by the United States of America, under the operation of the US Army Corps of Engineers, primarily for flood control. These two projects were combined due to their proximity, funding source, construction dates, and potential for overall impacts.

#### **PURPOSE & NEED**

The project is also intended to support local and regional goals and objectives of the City of Omaha and MAPA.

The Project is needed because of the insufficient roadway capacity, inadequate bridge conditions, discontinuity with adjacent roadways and intersections, and inadequate pedestrian facilities within the corridor.



Enhance
Vehicular
Transportation
System &
Improve
Connectivity



Reduce Driver Delays



Improve Pedestrian Accessibility The purpose of this project is to improve local and regional mobility by enhancing the vehicular transportation system and improving connectivity, reducing driver delays, and improving pedestrian accessibility along the 168th Street corridor. The project is also intended to support local and regional initiatives of the City of Omaha and the Metropolitan Area Planning Agency (or MAPA).

This project is needed because of insufficient roadway capacity, inadequate bridge conditions, discontinuity with adjacent roadways and intersections (that is, the surrounding roadways are four lane divided roadways while 168th Street remains as a two lane undivided road), and due to the inadequate pedestrian facilities within the corridor, as there are many places along this corridor where there are no sidewalks.

**168**<sup>TH</sup> **STREET IMPROVEMENTS** | City of Omaha





#### **PROJECT OVERVIEW**





Because of increasing traffic volumes, 168<sup>th</sup> Street's existing two-lane rural street will be upgraded to a four-lane urban street with turn lanes, curbs and gutters.

#### THE PROJECT INCLUDES:

- Installing drainage facilities and reconstructing water and wastewater mains and private utility lines
- Constructing concrete pavement, bike paths, sidewalks, and curb ramps
- Installing a new traffic signal, street lighting, and communications infrastructure
- Building retaining walls and noise walls
- Reconstructing adjacent roads to match improvements
- Rehabilitating and widening the bridge over Zorinsky Lake
- Erosion control and water quality basins







**168**<sup>TH</sup> **STREET IMPROVEMENTS** | City of Omaha

The proposed project would improve 168th Street from a two-lane, undivided, asphalt roadway to a four-lane, divided, concrete roadway with curbs and gutters, turn lanes, and continuous sidewalks along the entire corridor. Other improvements would include relocating utilities, new and improved traffic signals, retaining walls, noise walls, and reconstructing adjacent roadways to match with the proposed improvements. The bridge over Zorinsky Lake would also be rehabilitated and widened.

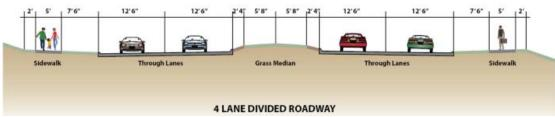
#### **PROPOSED ALTERNATIVE**



The **Proposed Alternative** is a four-lane roadway, with raised medians and curbs, and separated, parallel sidewalks or combination sidewalk/bike paths as shown.

In general, the proposed alternative for 168th Street would include a four-lane roadway, with raised medians that are 16 feet wide, four 12 and a half foot wide driving lanes, and 5-foot-wide sidewalks that are separated from the driving lanes with a 7 and a half foot wide grassed (or in some cases paved) shoulder.

PRELIMINARY PLAN

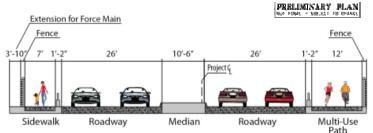


**168**<sup>TH</sup> **STREET IMPROVEMENTS** | City of Omaha



#### **PROPOSED ALTERNATIVE**





NEBRASKA

Cood life Creat Journey

the south side.

The proposed alternative maintains access to residential neighborhoods, Edward Zorinsky Recreation
Area, Lakeside Hospital, and the commercial areas at the northwest corner of 168th Street and West
Center Road. There would be some changes in access, and limitations on driveways with direct access to 168th

Street.

**168**<sup>TH</sup> **STREET IMPROVEMENTS** | City of Omaha

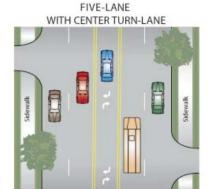
The proposed alternative also includes rehabilitation of the bridge over Zorinsky Lake. The rehabilitation of the bridge would include removing the entire bridge deck, widening and raising the existing piers and abutments, and replacing the deck with a new, wider slab at a slightly higher elevation. Trails under the bridge would be reconstructed to be ten feet wide, and a 12-foot-wide multi-use path would be included on the east side of the new bridge, while a 7-foot wide sidewalk would be added to the west side. The clearances for the trails under the bridge would be improved and would be at least 8 feet on the north side and 9 feet on

#### OTHER ALTERNATIVES CONSIDERED

THREE-LANE WITH CENTER TURN-LANE







168TH STREET IMPROVEMENTS | City of Omaha







#### OTHER ALTERNATIVES CONSIDERED





Several alternatives were considered for both the roadway and bridge improvements, all of which are explained in greater detail in the Draft EA. Tonight, I am only going to highlight a few of them.

Non-roadway alternatives, such as ride-sharing, fringe parking, mass transit, and signal optimization were also considered, but would not, by themselves, fully satisfy the purpose and need of the project. They also do not fully address the problems associated with the narrow two-lane bridge over Zorinsky Lake.

Several roadway alternatives were considered, but were found to not meet the purpose and need of the project, and would result in lower levels of service in the future. These alternatives included a three-lane roadway with a center turn lane, a four-lane roadway with no median or turn lanes, and a five-lane roadway (which is basically a four-lane roadway with a center turn lane and no median). Each of these alternatives presents numerous operational difficulties, and they do not meet the project's purpose and need.

Similarly, several alternatives were considered for the bridge improvements. These included various options to rehabilitate the existing bridge using different techniques, raising the bridge or building a new bridge, or re-aligning the roadway to allow the bridge to stay open during construction. These alternatives resulted in greater impacts to Zorinsky Lake, the floodplain and flood storage capacity of the lake, removal of trails, longer detours, and degradation of water quality. Additional details about specific alternatives are provided in the Draft EA.







#### **DRAFT ENVIRONMENTAL ASSESSMENT**



- Draft EA prepared under guidelines of the National Environmental Policy Act (NEPA)
- Evaluates social, environmental, and economic impacts of the project.
- Required due to federal funding.
- Federal Highway Administration (FHWA) is the lead agency.
- Results in Finding of No Significant Impact (FONSI) or a Notice to Prepare an Environmental Impact Statement (EIS) if there are significant impacts.

A Draft Environmental Assessment has been prepared for this project in accordance with federal guidelines referred to as the National Environmental Policy Act (or NEPA). NEPA requires a complete evaluation of the social, environmental, and economic impacts of proposed projects that utilize federal funding. This project is mostly funded by the Federal Highway Administration, who is the lead federal agency. The City of Omaha and the Nebraska Department of Roads are also signatories on the Draft EA. Following tonight's Public Hearing on the Draft EA, comments will be responded to in the Final EA, after which time the FHWA will issue its Decision Document. The Decision Document will either be a Finding of No Significant Impact (FONSI) or a Notice of Intent to prepare an **Environmental Impact Statement** (EIS) if the impacts are determined to be significant.

**168**<sup>TH</sup> **STREET IMPROVEMENTS** | City of Omaha







#### DRAFT ENVIRONMENTAL ASSESSMENT

#### AFFECTED RESOURCES

- Land Use
- Zorinsky Lake and Edward Zorinsky Recreation Area (Dam Site 18)
- Social and Economic Considerations
- Title VI and Environmental Justice
- · Right-of-Way, Acquisitions, and Relocations
- · Pedestrians, Bicyclists, and Accessibility for Individuals with Disabilities
- · Parks, Recreation Areas, and Section 4(f) Resources
- · Historic and Archeological Resources
- Water Resources and Water Quality
- · Wetlands and Riparian Areas
- Floodplains
- Vegetation, Wildlife, and Migratory Birds
- · Invasive species
- Threatened and Endangered Species
- Utilities
- Noise Impacts
- Air Quality, Mobile Source Air Toxics, and Greenhouse Gases
- Hazardous Materials and Recognized Environmental Conditions
- Visual Impacts and Aesthetic Considerations
- · Temporary Construction Impacts
- Secondary and Cumulative Impacts



The following list shows the resources that were evaluated in the Draft EA. Those that are highlighted are a few that we have selected to be presented this evening. The complete Draft EA is available online. A printed copy is available tonight for your review, as well as at several public locations, including the City of Omaha Public Works office, the Millard Branch Library, and the NDOR and FHWA offices. A complete listing of mitigation measures is included in the Draft EA. The following slides highlight some of the most relevant and important measures being taken to offset impacts from construction.

#### **ZORINSKY LAKE** | DAM SITE 18



- The City would obtain a permit from the USACE for modifications to Dam Site 18 and excavate to offset the flood storage impacts.
- Tree removal would be mitigated in accordance with a re-vegetation plan approved by the City and USACE.
- Disturbed areas would be re-vegetated with native species.

Zorinsky Lake, also known as Dam Site 18, is owned and operated by the United States Army Corps of Engineers. The primary purpose for construction of Zorinsky Lake was for flood control. Above the normal water surface elevation, is a zone of space reserved for the storage of flood waters. Any fill material placed into this flood storage zone, must be offset by an equal or greater area of excavation to maintain the capacity of the flood storage. The roadway improvements for 168th Street across the lake would require approximately 11,000 cubic yards of fill material to and widen the roadway. Therefore, two excavation areas would be created west of 168th Street, both north and south of the lake, which would offset this fill material. These areas would be turned into permanent stormwater detention basins following construction to improve water quality of roadway and bridge runoff. More details on this topic will be presented later, and are available in the Draft EA.

An easement exists for 168th Street across the land owned by the federal government, and allows for the widening of the roadway. Due to the need to excavate the basins to offset the fill material, the City would be required to obtain a temporary construction license from the Corps of Engineers, and also obtain an agreement for long-term maintenance of the basins. Tree removals and disturbed vegetation would be replaced in accordance with a re-vegetation plan that would be approved by the City Parks Department and the Corps of Engineers.

**168**<sup>TH</sup> **STREET IMPROVEMENTS** | City of Omaha





#### **SOCIAL & ECONOMIC CONSIDERATIONS**



- Access would be provided for residents temporarily affected by construction.
- Access to CHI Lakeside from 168<sup>th</sup> Street would be maintained at all times.
- Emergency services would be notified & coordinated with before and during construction.
- Vehicular and pedestrian access to Willowdale Elementary School at P Street would be maintained at all times while school is in session.
- U-turns would be allowed at designated areas to maintain access to certain areas.

US Deportment of Bongoctoffon Good Life Federal Highway Administration

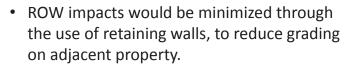


**168**<sup>TH</sup> **STREET IMPROVEMENTS** | City of Omaha

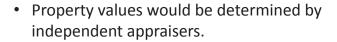
In order to minimize impacts to socio-economic resources (i.e. businesses, residences, schools, churches), the City has committed to maintaining access during construction, notifying schools and local groups prior to temporary closures, publishing notices in the newspaper, coordination with emergency services and the public, allowing for U-turns where needed for changes in access, identifying persons with special needs, and maintaining pedestrian access for the school crossing near Ehlers Street. Additional mitigation measures are presented in the Draft EA, which is available for review in the back.

#### **RIGHT-OF-WAY ACQUISITIONS & RELOCATIONS**





- · Designs are preliminary at this time.
- ROW acquisition will follow the Uniform Act.



The City has attempted to minimize impacts to ROW through the use of retaining walls where reasonable. Designs are preliminary at this time, and final areas of ROW won't be available until Final Design. Any acquisitions would follow the federal Uniform Act, and property values would be determined by an independent appraiser. Additional information on ROW acquisitions can be obtained at the table in the back following the public forum.







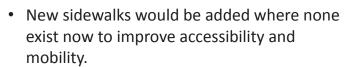


**168**<sup>TH</sup> **STREET IMPROVEMENTS** | City of Omaha

#### PEDESTRIAN & BICYCLIST ACCESSIBILITY



- Temporary alternate routes or advanced notice of closures would be provided, if necessary.
- Temporary crossings would be installed during construction to maintain connectivity.





 During construction, existing pedestrian access would be maintained to the maximum extent practicable along the entire corridor. minimized by providing access whenever possible using existing sidewalks and providing access to residents' homes at all times, using side streets if needed. Furthermore, the installation of new shared use paths and sidewalks throughout the entire corridor would allow for continuous north-south pedestrian and cyclist travel, which does not exist today.

Impacts to pedestrians would be

**168**TH STREET IMPROVEMENTS | City of Omaha

#### PARKS | TRAILS | SECTION 4(F) RESOURCES





- Temporary trail and boat access closures would be less than one year during construction.
- Temporary at-grade crossings would be provided for trail users at Zorinsky Lake.
   Phasing would be used to minimize impacts.
- Flaggers and signage would be used to notify trail users during construction.
- Retaining wall along Pinewood Park to minimize impacts to the park.
- Tree and vegetation impacts would be mitigated with a re-vegetation plan

U.S. Department of Transportation Federal Highway





**168**<sup>TH</sup> **STREET IMPROVEMENTS** | City of Omaha

#### **WATER QUALITY**





- The City would follow regional guidelines for stormwater permits.
- Permanent detention basins would be constructed at two locations (on north and south side of Zorinsky Lake, west of 168<sup>th</sup> Street) to improve water quality from road and bridge runoff.

Section 4(f) of the Department of Transportation Act defines parks and recreation areas, as well as wildlife management areas, as properties given special protection. Impacts to these properties cannot be approved unless there are no other feasible or prudent alternatives, or unless the impacts can be determined to be inconsequential (or "de minimis") impacts. Impacts can be permanent (meaning full acquisition of the property), temporary, or "constructive" (meaning that the proximity impacts of a transportation improvement would have such a negative impact on the resource as to eliminate the very activities that qualify it for 4(f) protection). There are two Section 4(f) properties on this project, Edward Zorinsky Lake and Recreation Area, and Pinewood

Impacts to these parks, trails, and recreation resources would be minimized to the maximum extent practicable, by using retaining walls to minimize ROW impacts, installing temporary pedestrian crossings, using flaggers and signage during construction, phasing construction to minimize impacts, and revegetating disturbed areas with appropriate vegetation. Also, public comments specific to Section 4(f) resources will be collected during the public comment period and considered by FHWA in their determination of inconsequential impacts (or "de minimis" impacts).

Impacts to water quality would be minimized or mitigated by following guidelines from regional stormwater permits and obtaining the appropriate permits. Two permanent stormwater detention basins would be constructed that would treat runoff from the roadway and the bridge over Zorinsky Lake before allowing it to enter the lake.







#### **WETLANDS & STREAMS**





- The City would obtain appropriate wetland permits.
- Impacts would be minimized through the use of retaining walls and temporary fencing.
- No direct impacts anticipated to Zorinsky Lake.

Impacts to wetlands are anticipated from the construction of the detention basins around Zorinsky Lake, as well as the culvert at Pinewood Park. These impacts are expected to be greater than one tenth of an acre, but less than one half of an acre. Appropriate permits would be obtained from the Corps of Engineers for impacts to streams and wetlands, and impacts would be avoided and minimized to the extent practicable by using retaining walls and temporary fencing.

**168**<sup>TH</sup> **STREET IMPROVEMENTS** | City of Omaha







#### **FLOODPLAINS**



- Existing roadway alignment offers the least amount of possible impact to the floodplain.
- Impacts minimized by using existing embankment and minimizing fill.
- Appropriate floodplain modeling was conducted, and permits will be obtained.
- No planned increase in surface water elevation or floodwater elevations.

There is a 100-year floodplain that is crossed by 168th Street at Zorinsky Lake. Due to the existing roadway embankment, the narrowest area of the floodplain is situated along the current roadway alignment. Impacts to the floodplain have been minimized by not realigning the roadway, and using the existing roadway embankment. All appropriate floodplain modeling has been conducted to adequately size the bridge opening, and all necessary permits would be obtained in compliance with State of Nebraska and FEMA guidelines. There would be no rise in floodwater levels.







#### **INVASIVE SPECIES**





- Mitigation commitments have been developed to avoid the spread of zebra mussels and other invasive species.
- Construction equipment will be cleaned prior to and after being in the lake.

Due to the presence of Zebra Mussels in Zorinsky Lake, several mitigation commitments have been developed to avoid the spread of these invasive species that include inspecting and washing machinery, and taking precautions during construction in the water.





**168**<sup>TH</sup> **STREET IMPROVEMENTS** | City of Omaha

#### **UTILITIES**



Coordination letters, notifications, and agreements with utility companies would be used.



U.S.Department of Rengoriation Federal Highway



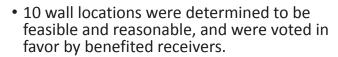


**168**<sup>TH</sup> **STREET IMPROVEMENTS** | City of Omaha

Utilities along the corridor would need to be replaced and relocated. Coordination has already occurred with utility companies to identify utilities in the corridor, and to plan for their relocations. Coordination would continue throughout construction, and agreements would be developed to relocate utilities in accordance with existing guidelines.

#### **NOISE IMPACTS**





- · Proposed walls do not block all sound
- Funded by federal and local funds, no cost to homeowner
- Vary in height
- Final design profile may differ slightly

Due to future noise levels, a study was conducted to identify potential noise mitigation measures (such as noise walls) were evaluated for their ability to reduce noise levels. Those that were determined to be feasible and reasonable were voted on by the benefitted receivers (those people behind the wall). Following the voting and determination of applicable criteria, ten noise wall locations were voted in favor of by the people benefitted by the walls. Noise walls would be consistent with those recently constructed on other City projects. These walls will not block all sound, and the final design may vary slightly from the profiles shown here. Walls would vary in height from 6-17 feet tall, but most would be approximately 12 feet tall or less. Walls would be built with no cost to the homeowner. Additional information is available on this topic, and can be found at the back table after the public forum.









**168**<sup>TH</sup> **STREET IMPROVEMENTS** | City of Omaha

#### **VISUAL IMPACTS & AESTHETICS**



- Trees in the ROW would not be replaced.
- Tree impacts in the existing ROW would not be mitigated. Instead, the City would provide funding for future tree planting projects that meet requirements of the *Green Streets Plan* for Omaha.



Re-vegetation plans would be developed for Zorinsky recreation area and Pinewood Park

Trees within the right-of-way (on City property) would not be replaced; rather the City would contribute funds to the Planning Department to create specific roadway beautification projects in compliance with the City's Green Streets Plan for Omaha. More information on this document is available online, but in general, it provides guidelines for planting trees along City roadways where they would be most successful. Trees removed from the Edward Zorinsky Recreation Area to excavate the stormwater detention basins would be replaced in compliance with a revegetation plan that would be approved by the City's Parks Department. Questions on landscaping, trees, signage and other similar impacts can be addressed at the ROW table.







**168**<sup>TH</sup> **STREET IMPROVEMENTS** | City of Omaha

#### **TEMPORARY CONSTRUCTION IMPACTS**





- Traffic would be maintained in both directions for the majority of the project.
- Trash service and mail delivery would not be interrupted.
- Dust emissions would be controlled.
- Best Management Practices would be used to minimize temporary construction impacts, including dust control, working hours, sediment and erosion control, and temporary fencing.

Traffic would be maintained in both directions along 168th Street for the majority of the project, including the bridge across Zorinsky Lake. Trash services and mail delivery would not be interrupted. Notifications and signage, much like the dynamic message signs along 168th Street for tonight's meeting, door hangars, and notifications in the newspaper, would be used to notify the traveling public of detours and construction progress.

Best Management Practices (BMPs) would be used to mitigate for temporary construction impacts. These could include dust control, limiting working hours, sediment control, and temporary fencing. If you have special needs for fencing (say for a pool or a large pet), the City would coordinate directly with you prior to construction.

**168**<sup>TH</sup> **STREET IMPROVEMENTS** | City of Omaha







#### **TEMPORARY CONSTRUCTION IMPACTS**

- A three month closure of 168<sup>th</sup> Street would be required to reconstruct the culvert at Pinewood Park (between Frances and Pine Street).
- This closure would occur during the summer while school is out of session.
- Coordination with the public, emergency services, Lakeside Hospital and schools will occur.



There would need to be up to a three month closure of 168th Street to re-construct a large culvert between Frances Street and East Pine Street, near Pinewood Park. This phase of the project would be scheduled to occur during the summer while school is out of session. Alternate routes of 180th Street and Bob Boozer Drive, would be available to motorists. Coordination with emergency service providers, schools, Lakeside Hospital, and the public would occur prior to this closure.

#### PRELIMINARY COST ESTIMATE



The cost of the project would be paid for 80% by the Federal government, and 20% by the City of Omaha

Construction Costs (not including Right-of-Way, or Engineering) are estimated at

\$15.2 MILLION



The current cost estimate presented in the Draft EA for this entire project is approximately 15.2 Million dollars. This would be funded 80% by the federal government (through FHWA), and the remaining 20% would be paid for by the City of Omaha. Cost estimates are preliminary at this point and subject to change based on inflation, bids, available funding, and other factors. The cost estimate will be updated in the Final EA and the Capital Improvement Plan this summer.

168TH STREET IMPROVEMENTS | City of Omaha







#### PROPOSED PROJECT SCHEDULE



This project is currently scheduled to begin in 2021.

Some utility work may begin ahead of this time.

ROW is scheduled to be acquired in late 2018 and 2019.



PRELIMINARY PLAN NOT FINE - SUPLECT IT OFFICE FHWA will issue their Decision Document this summer, following completion of the Final EA. If the finding is one of no significant impact, Final Design can begin, and would be expected to be completed by next spring. Once Final Design has been approved, ROW acquisition can begin, which will take approximately 18 months to 2 years. The proposed schedule is to begin construction in 2021, although some utility work may begin ahead of this time. Construction would take approximately two years, and would be completed primarily under traffic - meaning that the roadway would remain open during most of the construction. The goal is to have the roadway completely open to traffic following the 2022 construction season.







#### **PUBLIC INVOLVEMENT**





Public Hearing (Tonight)
May 11<sup>th</sup>, 2017

Draft EA available on City and NDOR websites, Millard Library, and other locations.

Public Forum tonight to record spoken comments

Written/emailed comments accepted until May 26th, 2017

hearing, is being held to provide you an opportunity to review the engineering plans and the Draft EA, and to provide official comments that will be responded to and included in the Final EA. The Final EA is expected to be completed this summer, and would be available for review in a similar manner as the Draft EA. Comments can be taken at the microphone in a few moments, recorded on a comment form and left with our team tonight, or they can be emailed or mailed in by May 26, 2017. Anyone signing in tonight will receive a notice of the availability of the Final EA.

Tonight's meeting, a public

**168**<sup>TH</sup> **STREET IMPROVEMENTS** | City of Omaha







#### **OPEN HOUSE STATIONS**



**ENGINEERING & DESIGN** 



**SECTION 4(F) / PARKS / TRAILS** 



**ENVIRONMENTAL ASSESSMENT** 



**RIGHT-OF-WAY** 



**NOISE IMPACTS** 





**168**<sup>TH</sup> **STREET IMPROVEMENTS** | City of Omaha

Again, following the public forum, there will be project representatives available to answer specific questions at the tables in the back about several topics, which include: noise, right-of-way, impacts to parks and recreation areas, and engineering and design.

### CONTACT





Jon Meyer

City of Omaha, Public Works Dept.

1819 Farnam St Omaha, NE 68183 phone: (402) 444-4191 email: jon.meyer@cityofomaha.org

> STPC-3811(1) and STPC-3811(2) CN 22209 and CN 22210

The City of Omaha thanks you for your participation!

With that, thank you for coming tonight. If you have questions after tonight, please direct them to Jon Meyer at the City of Omaha. At this time, our panel will take questions from the public. If you have a question, please step up to the microphone, state your name, and sign in on the sheet so we will be sure to have your name spelled correctly on the record. As mentioned earlier, if you would like to leave a comment without making a public statement, there are forms available on the table where you came in.









Poppleton Avenue to Ehlers Street Omaha, NE







# WELCOME

6:30-7PM

Open House

7-7:30PM

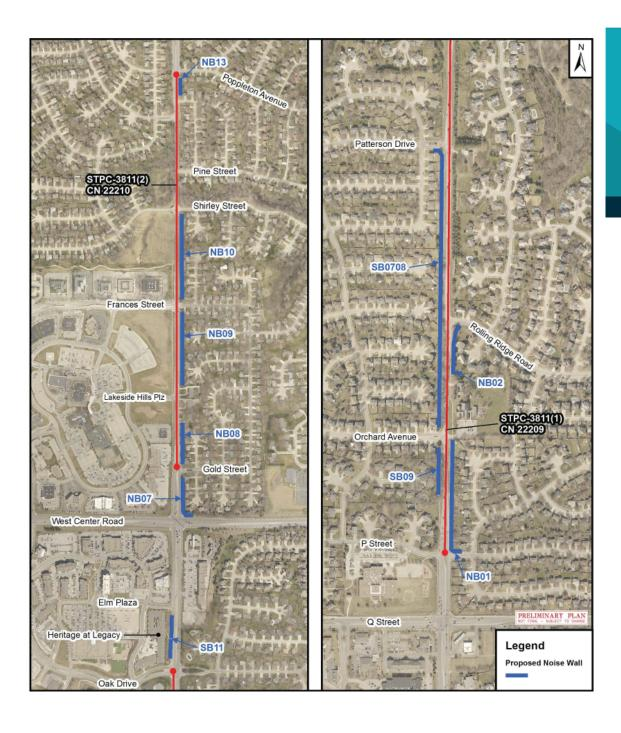
Presentation

7:30-8PM

Public Q&A

8-8:30PM

Open House



Poppleton Avenue to Ehlers Street

# PROPOSED NOISE WALL LOCATIONS







Poppleton Avenue to Ehlers Street Omaha, NE





#### **Project Overview**

Because of increasing traffic volumes, 168th Street's existing two-lane rural street will be upgraded to a four-lane urban street with turn lanes, curbs and gutters.

#### **The Project Includes:**

- » Installing drainage facilities and reconstructing water and wastewater mains and private utility lines
- » Constructing bike paths, sidewalks, and curb ramps
- » Installing a new traffic signal, street lighting, and communications infrastructure
- » Building retaining walls and noise walls
- » Reconstructing adjacent roads to match with the improvements
- » Rehabilitating and widening the bridge over Zorinsky Lake













Poppleton Avenue to Ehlers Street | Omaha, NE





## **PROJECT PURPOSE**





Reduce Driver Delays



The Project is needed because of the insufficient roadway capacity, inadequate bridge conditions, discontinuity with adjacent roadways and intersections, and inadequate pedestrian facilities within the corridor.

Poppleton Avenue to Ehlers Street | Omaha, NE



## **PROJECT TIMELINE**



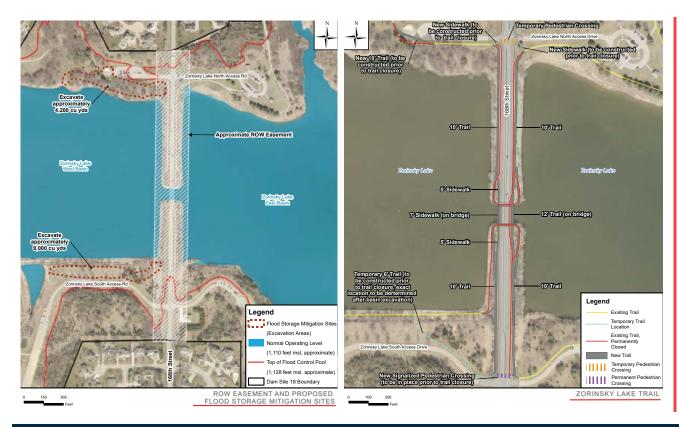
PRELIMINARY PLAN
NOT FINAL - SUBJECT TO CHANGE

Poppleton Avenue to Ehlers Street | Omaha, NE











Zorinsky Lake

Pinewood Park

# **168th Street Improvements**

Poppleton Avenue to Ehlers Street | Omaha, NE



#### Do you have any comments or questions?

If so, we would like to hear from you. Please write your comments in the space below and return them to the City of Omaha. You can submit this form at the Public Hearing, or you may mail it later. Please return by May 26, 2017. Thank you for your participation!

Public Hearing
Thursday, May 11, 2017
STPC-3811(1) and STPC-3811(2)
CN 22209 and CN 22210

Return to:	Jon Meyer, Design Division Omaha Public Works Department 1819 Farnam Street Omaha, NE 68183	Jon.Meyer@cityofomaha.org (402) 444-4191	
Please Print			
Name:			
Address:			
City, State	, Zip:		
Phone:			
Email:			

Written comments are considered public information and may be shared with appropriate local, state or federal agencies as well as the general public, as part of the project development process.

Fold

Place Stamp Here

#### Jon Meyer

Omaha Public Works Department 1819 Farnam St Omaha, NE 68183



#### Public Hearing - May 11, 2017

Name	Contact Information	Interest (Property Owner, Government Official, or Interested Citizen)	Please Check Appropriate Boxes			
			Notification	Sex	Ethnicity	
Please Print DICK & KATHIE NETLEY	Address 16408 PASKDEHA CIN OMAHA, 14E 68130	PROPERTY	□Mailing       □Website         □Newspaper       □Friend         □Message Board       □ Other	™ ⊠ F	White	
Pat & Ken Schlueter	City/Zip  Address 16723 Poppleton Ave (88/30)	owner	☐Mailing ☐Website ☐Newspaper ☐Friend ☐Message Board ☐ Other	ØM ØF	☐ White ☐ Latino ☐ Black ☐ American Indian/Alaskan Native ☐ Asian Pacific Islander ☐ Other	
Please Print AL Zach	4704 So. 163 Sf city/Zip 68135	Owner	□Mailing	⊠́м □ F	White ☐ Latino ☐ Black ☐ American Indian/Alaskan Native ☐ Asian Pacific Islander ☐ Other	
Anne Berryman	Address 16832 L Circle Omaha 68135 City/Zip	owner		□M ⊠F		
Please Print Shonni Johnson	Address 1525 S 169th Ave Dmaha 68130	owner	☐Mailing ☐Website ☐Newspaper ☐Friend ☐Message Board ☐ Other	□ M □ F	☐ White ☐ Latino ☐ Black ☐ American Indian/Alaskan Native ☐ Asian Pacific Islander ☐ Other	
Please Print	Address  City/Zip			□ M □ F	☐ White ☐ Latino ☐ Black ☐ American Indian/Alaskan Native ☐ Asian Pacific Islander ☐ Other	
Please Print	Address  City/Zip		□Mailing       □Website         □Newspaper       □Friend         □Message Board       □ Other	□ M □ F	☐ White ☐ Latino ☐ Black ☐ American Indian/Alaskan Native ☐ Asian Pacific Islander ☐ Other	
Please Print	Address  City/Zip			□ M □ F	☐ White ☐ Latino ☐ Black ☐ American Indian/Alaskan Native ☐ Asian Pacific Islander ☐ Other	



Public Hearing - May 11, 2017

Name	Contact Information	Interest (Property Owner, Government Official,	Please Check Appropriate Boxes			
		or Interested Citizen)	Notification	Sex	Ethnicity	
Ren Schlueter	Address 16723 Poppleton Aca City/Zip AHA 68130	Property	☐Mailing ☐Website ☐Newspaper ☐Friend ☐Message Board ☐ Other	D F	☐ White ☐ Latino ☐ Black ☐ American Indian/Alaskan Native ☐ Asian Pacific Islander ☐ Other	
Please Print  Please Print  Please Print	Address City/Zip		□Mailing       □Website         □Newspaper       □Friend         □Message Board       □ Other	□ M □ F	☐ White ☐ Latino ☐ Black ☐ American Indian/Alaskan Native ☐ Asian Pacific Islander ☐ Other	
Locas Klosternum	Omaha, NE	Inhuested Citizen	Mailing       Website         Newspaper       Friend         Message Board       Other	⊠M □ F	□ Atino    □ Black     □ American Indian/Alaskan Native     □ Asian Pacific Islander     □ Other	
Please Print	Address  Cily/Zip		☐ Mailing       ☐ Website         ☐ Newspaper       ☐ Friend         ☐ Message Board       ☐ Other	□ M □ F	□ White    □ Latino    □ Black     □ American Indian/Alaskan Native     □ Asian Pacific Islander     □ Other	
Please Print	Address  City/Zip		Mailing       □Website         □Newspaper       □Friend         □Message Board       □ Other	□ M □ F	□ White  □ Latino  □ Black     □ American Indian/Alaskan Native     □ Asian Pacific Islander     □ Other	
Please Print	Address City/Zip		Mailing       □Website         □Newspaper       □Friend         □Message Board       □ Other	□ M □ F	□ White    □ Latino    □ Black     □ American Indian/Alaskan Native     □ Asian Pacific Islander     □ Other	
Please Print	Address Cily/Zip		□ Mailing       □ Website         □ Newspaper       □ Friend         □ Message Board       □ Other	□ м □ F	☐ White ☐ Latino ☐ Black ☐ American Indian/Alaskan Native ☐ Asian Pacific Islander ☐ Other	
Please Print	Address City/Zip			□ M □ F	☐ White ☐ Latino ☐ Black ☐ American Indian/Alaskan Native ☐ Asian Pacific Islander ☐ Other	



Public Hearing - May 11, 2017

Name	Contact Information	Interest (Property Owner, Government Official, or Interested Citizen)	Please Check Appropriate Boxes			
			Notification	Sex	Ethnicity	
Please Print JUNGT KIDSTEVANOVAN	1000000 0 162 AVC 0000000 (18135	PO	☐Mailing ☐Website ☐Newspaper ☐Friend ☐Message Board ☐ Other	□ M □ F		
Jennifor Crumbliss	15518 Jones Cur cilpinaha NE (8154	IC	☐ Mailing ☐ Website ☐ Newspaper ☐ Friend ☐ Other	□ M		
Please Print	Address  City/Zio			□ M □ F	☐ White ☐ Latino ☐ Black ☐ American Indian/Alaskan Native ☐ Asian Pacific Islander ☐ Other	
Please Print	Address  Cily/Zip		☐Mailing ☐Website ☐Newspaper ☐Friend ☐Message Board ☐ Other	□ M □ F	☐ White ☐ Latino ☐ Black ☐ American Indian/Alaskan Native ☐ Asian Pacific Islander ☐ Other	
Please Print	Address  City/Zip		☐Mailing ☐Website ☐Newspaper ☐Friend ☐Message Board ☐ Other	□ м □ F	☐ White ☐ Latino ☐ Black ☐ American Indian/Alaskan Native ☐ Asian Pacific Islander ☐ Other	
Please Print	Address  City/Zip		☐Mailing ☐Website ☐Newspaper ☐Friend ☐Message Board ☐ Other	□ M □ F	☐ White ☐ Latino ☐ Black ☐ American Indian/Alaskan Native ☐ Asian Pacific Islander ☐ Other	
Please Print	Address  City/Zip		☐Mailing ☐Website ☐Newspaper ☐Friend ☐Message Board ☐ Other	□ M □ F	☐ White ☐ Latino ☐ Black ☐ American Indian/Alaskan Native ☐ Asian Pacific Islander ☐ Other	
Please Print	Address City/Zip		☐Mailing ☐Website ☐Newspaper ☐Friend ☐Message Board ☐ Other	□ M □ F	☐ White ☐ Latino ☐ Black ☐ American Indian/Alaskan Native ☐ Asian Pacific Islander ☐ Other	



Public Hearing - May 11, 2017

Name	Contact Information	Interest (Property Owner, Government Official, or Interested Citizen)	Please Check Appropriate Boxes			
			Notification	Sex	Ethnicity	
Please Print Kim Savard	Address 16271 Kolling Ridge Rd City/Zip 68135	Property Owner	☐Mailing ☐Website ☐Newspaper ☐Friend ☐Message Board ☐ Other	□ M >ÆDF		
Gernld Heiwan	Address 17532 K 5 T  City/Zip 68135	ONNER	☐ Mailing ☐ Website ☐ Newspaper ☐ Friend ☐ Message Board ☐ Other	ÀM □ F	White Latino Black American Indian/Alaskan Native Asian Pacific Islander Other	
Please Print  FATH BAVER	Address 1673SSPZING CR City/Zip	PROP, OWNER		□ M	☐ White ☐ Latino ☐ Black ☐ American Indian/Alaskan Native ☐ Asian Pacific Islander ☐ Other	
William Consil	Address 17016 PST	Owner		DKML	☐ White ☐ Latino ☐ Black ☐ American Indian/Alaskan Native ☐ Asian Pacific Islander ☐ Other	
Please Print KATHY CUNITE	25165 1674 AVECT	OWNEZ	Mailing	□M ´	White Latino Black American Indian/Alaskan Native Asian Pacific Islander Other	
Tomy Elen Hammon	Address 3106 So. 158 <sup>th</sup> City/Zip	OWNER	Mailing	AM AF		
Please Print	Address City/Zip			□ M □ F	☐ White ☐ Latino ☐ Black ☐ American Indian/Alaskan Native ☐ Asian Pacific Islander ☐ Other	
Please Print	Address City/Zip			□ M □ F	☐ White ☐ Latino ☐ Black ☐ American Indian/Alaskan Native ☐ Asian Pacific Islander ☐ Other	



#### Public Hearing - May 11, 2017

Name	Contact Information	Interest (Property Owner,	Please Check Appropriate Boxes			
100 SPR 100 SPR 1	SCHOOL SCHOOL SELECTION OF SCHOOL SCH	Government Official, or Interested Citizen)	Notification	Sex	Ethnicity	
Doug Munby	City/Zip OMAHA 68130	INTERESTED Citizen	Mailing	ØM □ F	White	
Please Print Robert Adams.	Address 16320 WESTERW City/Zip 66118	CHIEN.		ØM □F	☐ White ☐ Latino ☐ Black ☐ American Indian/Alaskan Native ☐ Asian Pacific Islander ☐ Other	
Please Print Suc Lambrecht	Address 17120 KAREN Cily/Zip		☐Mailing ☐Website ☐Newspaper ☐Friend ☐Message Board ☐ Other	□ M X(F	₩hite ☐ Latino ☐ Black ☐ American Indian/Alaskan Native ☐ Asian Pacific Islander ☐ Other	
Josh Williams	Address 44/1 5 168th Ave  Cily/Zip Omaha/68135  Address	Citizen	Mailing	⊠ M □ F	<ul><li>White ☐ Latino ☐ Black</li><li>☐ American Indian/Alaskan Native</li><li>☐ Asian Pacific Islander</li><li>☐ Other</li></ul>	
Please Print Travis Clark	Address 1615- 5.168+ AUR City/ZipOmaha, NR 68130	Property	☐Mailing ☐Website ☐Newspaper ☐Friend ☐Message Board ☑ Other	ØM □ F		
Please Print	Address City/Zip			□ M □ F	☐ White ☐ Latino ☐ Black ☐ American Indian/Alaskan Native ☐ Asian Pacific Islander ☐ Other	
Please Print	Address City/Zip		□Mailing     □Website       □Newspaper     □Friend       □Message Board     □ Other	□ M □ F	□ White    □ Latino    □ Black     □ American Indian/Alaskan Native     □ Asian Pacific Islander     □ Other	
Please Print	Address City/Zip			□ M □ F	☐ White ☐ Latino ☐ Black ☐ American Indian/Alaskan Native ☐ Asian Pacific Islander ☐ Other	





#### Public Hearing - May 11, 2017

Name	Contact Information	Interest (Property Owner,	Please Check Appropriate Boxes			
		Government Official, or Interested Citizen)	Notification	Sex	Ethnicity	
Matt Grabowsci	Address 17032 L St	owner		₩ M	☐ White ☐ Latino ☐ Black ☐ American Indian/Alaskan Native	
	Oracles NE 68135 City/Zip	0	Message Board ☐ Other	□F	☐ Asian Pacific Islander ☐ Other	
Please Print Bill Hutfles	Address / 6612 DORCAS CER	(1)	Mailing □Website □Newspaper □Friend	M	White	
+ JANE	OMAHA NE 68130 City/Zip	OWNER	☐Message Board ☐ Other	₩ F	☐ Asian Pacific Islander ☐ Other	
Angel Pletka	9901 Jan J Fershing	CTOUT OFFICIAL	☐Mailing ☐Website ☐Newspaper ☐Friend	□м	☐ White ☐ Latino ☐ Black ☐ American Indian/Alaskan Native	
Thinger recrea	Oman Legiz	WACE	☐Message Board ☐ Other	□F	☐ Asian Pacific Islander☐ Other☐	
Carolyny Joe	Address 16107 Audrey St	owner		□м		
Zilet	Amaha &8136	000, 4.	☐Message Board ☐ Other	□F	☐ Asian Pacific Islander ☐ Other	
Please Print	Address 16808 Pine St.			□ M Ø F	White ☐ Latino ☐ Black ☐ American Indian/Alaskan Native	
Kay Kouffmann	Omaha, NE 68/38	OWNER	☐Message Board ☐ Other	,⊠(F	☐ Asian Pacific Islander ☐ Other	
Please Print	17209 orward fre		☐Mailing ☐Website ☐Newspaper ☐Friend	ДМ	White ☐ Latino ☐ Black ☐ American Indian/Alaskan Native	
Relaciongwell	City/Zip U8135	owner	Message Board  Other	M VALE	☐ Asian Pacific Islander ☐ Other	
Please Print	Address	TRAIL	☐Mailing ☐Website	-	₩hite ☐ Latino ☐ Black	
There Swope	19710 BELLBROOK BLYD GRETNA, NE 48028	168 th/	□Newspaper □Friend □Message Board ☑Other	<b>≥</b> €M □ F	☐ American Indian/Alaskan Native ☐ Asian Pacific Islander ☐ Other	
Please Print	Address		☐Mailing ☐Website ☐Newspaper ☐Friend	□м	☐ White ☐ Latino ☐ Black ☐ American Indian/Alaskan Native	
	City/Zip		☐Message Board ☐ Other	□F	☐ Asian Pacific Islander ☐ Other	
					7	



#### Public Hearing - May 11, 2017

Name		(Property Owner,	perty Owner, Please Check Appropriate Boxes		
		Government Official, or Interested Citizen)	Notification	Sex	Ethnicity
Robert Urban	Address 3/195.167 City/Zip 1/8/30	owner	✓ Mailing	ÆM □F	□ White    □ Latino    □ Black     □ American Indian/Alaskan Native     □ Asian Pacific Islander     □ Other
Joseph i Liz Eddwd	Address 17017 Karen City/Zin D Nathan 68135	Ower		⊠M ⊠F	
MKET Colleen KIRK	Address (6328 Spring (12) City/Zip Quille NE 68130	Owner	☐Mailing ☐Website ☐Newspaper ☐Friend ☐Message Board ☐Other	À™ IJF	Marican Indian/Alaskan Native  ☐ Asian Pacific Islander  ☐ Other
Please Print Dillon Savare	Address 16271 Rolling Lidge Rd city/Zip 68135	Jungr James		⊠⁄M □ F	White Latino Black American Indian/Alaskan Native Asian Pacific Islander Other
Please Print Lisa Books	19165.167 th Ace Circl City/Zip 108/30	le Owner	Mailing	□ M ▼IF	White Latino Black American Indian/Alaskan Native Asian Pacific Islander Other
Please Print Orges	Address 16754 Frances St city(ip) make 68130	Owner		ÍXM □ F	White Latino Black American Indian/Alaskan Native Asian Pacific Islander Other
Please Print  Sill Zavadil	Address 16718 Spring Circle Danha 68130 City/Zip	Duren	☐Mailing ☐Website ☐Newspaper ☐Friend ☐Message Board 凝 Other	<b>₩</b>	Mhite ☐ Latino ☐ Black☐ American Indian/Alaskan Native☐ Asian Pacific Islander☐ Other☐
Please Print Will Wright	Address 17476 Orchand City/Zip Orchand (09125)	Owner		⊠.M □ F	□ Mhite    □ Latino    □ Black     □ American Indian/Alaskan Native     □ Asian Pacific Islander     □ Other



#### Public Hearing - May 11, 2017

Name	Contact Information	Interest (Property Owner, Government Official,	Please Check Appropriate Boxes			
		or Interested Citizen)	Notificat	ion	Sex	Ethnicity
Please Print  Non Swansan	Address 45325. Ili7 Ave, Gity/Zip Omaha le8135	frog. ovmr	☐Mailing ☐Newspaper ☐Message Board	☐Website ☐Friend ☐ Other	DXM □ F	Mhite
Please Print Claric Bogseth	Address 3127 S.169 Plaga City/Zip Omeha 68130	property	☐Mailing ☐Newspaper ☐Message Board	☐Website ☐Friend ☐ Other	<b>Ж</b> м □ F	Ä-White ☐ Latino ☐ Black ☐ American Indian/Alaskan Native ☐ Asian Pacific Islander ☐ Other
BRIQU ACKLEY	Address 536 SO. 161 ST CINDE OMOHA, NE 68118	LIVING HOPE CHUNCH	☐Mailing ☐Newspaper ☑Message Board	☑Website ☑Friend ☐ Other	☐ M □ F	☐ White ☐ Latino ☐ Black ☐ American Indian/Alaskan Native ☐ Asian Pacific Islander ☐ Other
Louise Witcot	Address 4435 S. 173 "It City/Zip Omaha NE 68135	proparar concer with before traps	☐Mailing ☐Newspaper ☐Message Board	☐Website ☐Friend ☐ Other	□ M □ F	White ☐ Latino ☐ Black ☐ American Indian/Alaskan Native ☐ Asian Pacific Islander ☐ Other
Please Print  Mike Schleich	Address 3431 S 161 GC City/Zip	Property owar	☐Mailing ☐Newspaper ☑Message Board	☐Website ☐Friend ☐ Other	√Q_M □ F	☐ White ☐ Latino ☐ Black ☐ American Indian/Alaskan Native ☐ Asian Pacific Islander ☐ Other
Please Print John, Annette Kelly	Address 2605 S. 167th Ave City/Zip 68136	Pro perty Owner	☐Mailing ☐Newspaper ☐Message Board	☐Website ☐Friend ☐ Other	ØM ØF	☐ White ☐ Latino ☐ Black ☐ American Indian/Alaskan Native ☐ Asian Pacific Islander ☐ Other
Please Print Chris & Judy Boughter	Address 16805 Pine St. Omaha, NE 68130 City/Zip	Property Owner	☐Mailing ☐Newspaper ☑Message Board	☐Website ☐Friend ☐ Other	Øм Øf	White
Vohr PLEBOVEK	Address 16808 L CIR OMAHANE City/Zip 68135	ouver	Mailing ☐Newspaper ☐Message Board	☐Website ☐Friend ☐ Other	Ď M Ŭ F	



#### Public Hearing - May 11, 2017

Name	Contact Information	Interest (Property Owner, Government Official, or Interested Citizen)	Please Check Appropriate Boxes			
			Notification	Sex	Ethnicity	
Please Print Patti White	Address  16823 Holmes Circ City/Zip 68135		□Mailing       □Website         □Newspaper       □Friend         □Avlessage Board       □ Other	□ M □F	☐-White ☐ Latino ☐ Black ☐ American Indian/Alaskan Native ☐ Asian Pacific Islander ☐ Other	
Please Print Donnie Coragzkousk,	Address  City/Zip 1604 Polk			□ M □ F	□ White    □ Latino    □ Black     □ American Indian/Alaskan Native     □ Asian Pacific Islander     □ Other	
Larreine Chamber	Address 17530 Polkst		☐ Mailing       ☐ Website         ☐ Newspaper       ☐ Friend         ☐ Message Board       ☐ Other	□ M □ F	☐ White ☐ Latino ☐ Black ☐ American Indian/Alaskan Native ☐ Asian Pacific Islander ☐ Other	
Mike Carsen	Address M CIN 16918 M CIN 68135		☐ Mailing ☐ Website ☐ Newspaper ☐ Friend ☐ Other	Ď₩ □ F	White ☐ Latino ☐ Black ☐ American Indian/Alaskan Native ☐ Asian Pacific Islander ☐ Other	
Norman Herrich	Address 7 Pine St Omaha NE 68130	<b>4</b>		⊠M □ F	⊠ White	
Piease Print Bob Matts	16574 Bancrofts City/Zip Oinel 6813		□Mailing       □Website         □Newspaper       □Friend         □Message Board       □ Other	ÆM □ F	White	
Mary Buleous	Address i 1801 So 1718t city/Zip OMAha NEGRI	CF BD	Mailing Website Newspaper Friend Message Board Other	□ M ★F		
Susan Hary	Address 1814 SO 1718+ CF City/Zip Omaha NE 68	<i>B</i> 0	☐ Mailing ☐ Website ☐ Newspaper ☐ Friend ☐ Other	□M ÆF	☐ American Indian/Alaskan Native☐ Asian Pacific Islander☐ Other☐	



#### Public Hearing - May 11, 2017

Name	Contact Information	Interest (Property Owner, Government Official,	Please Check Appropriate Boxes			
		or Interested Citizen)	Notification	Sex	Ethnicity	
Please Print Erc Sabin	Address 13)75/68 AVE CMANA, NE 68/30 City/Zip	PROP CWNEIT,	Mailing	M D F	White ☐ Latino ☐ Black ☐ American Indian/Alaskan Native ☐ Asian Pacific Islander ☐ Other	
Please Print Bill HATSRINGTON	Address 1923 S. 167 THAVEGE City/Zip OMAHA NEGOSIO	PROA.	Mailing   Website   Priend   Message Board   Other	<b>Æ</b> M □ F	☐ White ☐ Latino ☐ Black ☐ American Indian/Alaskan Native ☐ Asian Pacific Islander ☐ Other	
Please Print Terresa lieune	17106 Pattorson Dr	home	☐Mailing ☐Website ☐Newspaper ☐Friend ☐Other	M N	Mhite ☐ Latino ☐ Black☐ American Indian/Alaskan Native☐ Asian Pacific Islander☐ Other☐	
Larry + Phyllis Tennison	Address 1723 S. 167th Cir. Omaha Cily/Zip 68130	Property		M M F		
MATT KONTE	Address 16782 16 City/Zip	. ((	☐Mailing ☐Website ☐Newspaper ☐Friend ☐Message Board ☐ Other	ØM □ F	□ White    □ Latino    □ Black    □ American Indian/Alaskan Native    □ Asian Pacific Islander    □ Other	
Chris Boughter	Address City/Zip		□ Mailing       □ Website         □ Newspaper       □ Friend         □ Message Board       □ Other	□ M □ F	☐ White ☐ Latino ☐ Black ☐ American Indian/Alaskan Native ☐ Asian Pacific Islander ☐ Other	
Please Print Barb Foote	16906 N'Circle		□ Mailing       □ Website         □ Newspaper       □ Friend         □ Message Board       □ Other	□ M '□'F	'∰White	
CHARLES WISE	Address 1812 5,167 Ave Civ.  City/Zip 68130	11	Mailing	M D F		



## Public Hearing - May 11, 2017

Name	Contact Information	Interest (Property Owner, Government Official, or Interested Citizen)	Please (	Check App	propriate Boxes
	et anna Musikeetti Kasal ataali Kasakaa, Sakakaa Hii Va B		Notification	Sex	Ethnicity
Al Williams	Address 4817 5, 167th St. Oursha, NE 68135 City/Zip	Prop Owner	☐Mailing ☐Website ☐Newspaper ☐Friend ☐Message Board ☒Cother	4	
BREG VICKROY	Address 1420 So. 167th ST OMAHA NE City/Zip 681'50		Mailing	_ м _ F	☐ White ☐ Latino ☐ Black ☐ American Indian/Alaskan Native ☐ Asian Pacific Islander ☐ Other
Mark Spurgeon	Address 3404 5. 1694 Plz Omaha, N & 8130	property	Mailing   Website   Newspaper   Friend   Other	<b>⊠</b> M □ F	White ☐ Latino ☐ Black ☐ American Indian/Alaskan Native ☐ Asian Pacific Islander ☐ Other
Please Print IM AWDREWS	Address 16756 602D, ST OMAHA, NE 68130 City/Zip	PROPERTY	☐ Website ☐ Newspaper ☐ Friend ☐ Message Board ☐ Other	□ M □ F	☐ White ☐ Latino ☐ Black ☐ American Indian/Alaskan Native ☐ Asian Pacific Islander ☐ Other
TERRY HODGE	Address 1725 S. 16674CD OMAHA, DE 18130 City/Zip	Proborny	□Mailing	ØM □ F	White    Latino    Black    American Indian/Alaskan Native    Asian Pacific Islander    Other
Please Print Bobbrate	Address 16556 Niga Cirl Omaha 68170	1/	□Mailing     □Website       □Newspaper     □Friend       ☑Message Board     □ Other	₫M □ F	White ☐ Latino ☐ Black ☐ American Indian/Alaskan Native ☐ Asian Pacific Islander ☐ Other
Please Print	Address  City/Zip		☐Mailing ☐Website ☐Newspaper ☐Friend ☐Message Board ☐ Other	□ M □ F	☐ White ☐ Latino ☐ Black ☐ American Indian/Alaskan Native ☐ Asian Pacific Islander ☐ Other
Please Print	Address City/Zip			□ M □ F	☐ White ☐ Latino ☐ Black ☐ American Indian/Alaskan Native ☐ Asian Pacific Islander ☐ Other



# Public Hearing - May 11, 2017

Name	Contact Information	Interest (Property Owner,	Please Check Appropriate Boxes		
		Government Official, or Interested Citizen)	Notification	Sex	Ethnicity
Please Print  FRUEST GUTIERRE	Address 7 16336 X St- City/Zip	Whuster Celign	☐ Mailing ☐ Website ☐ Newspaper ☐ Friend ☐ Other	<b>3</b> F	☐ White ☐ Latino ☐ Black ☐ American Indian/Alaskan Native ☐ Asian Pacific Islander ☐ Other Auman
Please Print  Rick Fox	Address 17038 M ST  Gity/Zip Omaha 68135	Property		ØM □F	
Please Print  WILLIAM PINGEC	Address 4419 5 16774 AVE City/Zip Om AHA NE 68135		☑Mailing ☑Website □Newspaper □Friend □Message Board □ Other	ÐM . □F	White ☐ Latino ☐ Black ☐ American Indian/Alaskan Native ☐ Asian Pacific Islander ☐ Other
Tom EVERSPEX	Address 3811 S. 163 Cia  City/Zip	P.O.	☐Mailing ☐Website ☐Newspaper ☐Friend ☐Message Board ☐ Other	ÄM □ F	White Latino Black American Indian/Alaskan Native Asian Pacific Islander Other
Please Print Add CHARUS Cours	Address  (70146 ST  City/Zip	P.o.	Mailing	XIM □ F	White ☐ Latino ☐ Black ☐ American Indian/Alaskan Native ☐ Asian Pacific Islander ☐ Other
DEBORAH FENGER	Address 4817 5. 167 ST. City/Zip	Po	☐ Mailing ☐ Website ☐ Newspaper ☐ Friend ☐ Other	□ M ŅF	<ul> <li>White ☐ Latino ☐ Black</li> <li>☐ American Indian/Alaskan Native</li> <li>☐ Asian Pacific Islander</li> <li>☐ Other</li> </ul>
Please Print JEFF WINKELBAUEL SUZANNE ROSE	Address  16532 M ST  City/Zip	Po	☐ Mailing ☐ Website ☐ Newspaper ☐ Friend ☐ Other	Ю М Б	☐ White ☐ Latino ☐ Black ☐ American Indian/Alaskan Native ☐ Asian Pacific Islander ☐ Other
Please Print	Address  Cily/Zip		□Mailing       □Website         □Newspaper       □Friend         □Message Board       □ Other	□ M □ F	☐ White ☐ Latino ☐ Black ☐ American Indian/Alaskan Native ☐ Asian Pacific Islander ☐ Other



### Public Hearing - May 11, 2017

Name	Contact Information	Interest (Property Owner,	Please Check Appropriate Boxes		
, name		Government Official, or Interested Citizen)	Notification	Sex	Ethnicity
BOB LEPLEY	Address 16759 K CIR  City/Zip OMAHA 68135	PROP DWNER	☐Mailing ☐Website ☐Newspaper ☐Friend ☐Message Board ☐ Other	M □ F	White
Please Print LINDA FITZPATRICK	4318 S. 169 AVECIR City/Zip DMAHA 68135	89	□Mailing □Website □Newspaper □Friend □Message Board □Other	□ M IX F	₩ White
Nick Schlick	2417 S 166th St	Property Owner	□ Mailing         □ Newspaper         □ Friend         □ Other         □ Other         □ Newspaper         □ Other         □ Other	⊠ M □ F	White
Please Print	Address  Cily/Zip		Mailing       Website         Newspaper       Friend         Message Board       Other	□ M □ F	☐ White ☐ Latino ☐ Black ☐ American Indian/Alaskan Native ☐ Asian Pacific Islander ☐ Other
Please Print	Address  City/Zip		Mailing       Website         Newspaper       Friend         Message Board       Other	□ M □ F	☐ White ☐ Latino ☐ Black ☐ American Indian/Alaskan Native ☐ Asian Pacific Islander ☐ Other
Please Print	Address  City/Zip		□Mailing       □Website         □Newspaper       □Friend         □Message Board       □ Other	□ M □ F	☐ White ☐ Latino ☐ Black ☐ American Indian/Alaskan Native ☐ Asian Pacific Islander ☐ Other
Please Print	Address City/Zip		Mailing       □Website         □Newspaper       □Friend         □Message Board       □ Other	□ M □ F	□ White □ Latino □ Black □ American Indian/Alaskan Native □ Asian Pacific Islander □ Other
Please Print	Address City/Zip		□Mailing     □Website       □Newspaper     □Friend       □Message Board     □ Other	□ м □ F	☐ White ☐ Latino ☐ Black ☐ American Indian/Alaskan Native ☐ Asian Pacific Islander ☐ Other



## Public Hearing - May 11, 2017

Name	Contact Information	Interest (Property Owner,	Please Check Appropriate Boxes		
		Government Official, or Interested Citizen)	Notification	Sex	Ethnicity
Toes Caro Balus	Address 16289 L St. Omaha, NE 68135	Owners	Alailing Website Newspaper Friend Message Board Other	M M F	White
Please Print  Nex 0	Address 17270 MADISON ST City/Zip OMAAD, NZ EZIBY	Proximity	☐ Mailing       ☐ Website         ☐ Newspaper       ☐ Friend         ☑ Message Board       ☐ Other	ØM □ F	₩hite
Tayalthon + Con	City/Zij Omaha, NZ 52134 Address 14295.167th Are City/Zip Omaha, 68130	property	☐Mailing ☐Website ☐Newspaper ☐Friend ☐Message Board ☐ Other	M DF	☐ White ☐ Latino ☐ Black ☐ American Indian/Alaskan Native ☐ Asian Pacific Islander ☐ Other
LISA ENLOWS	601 S. 16 17/ Circle	owner	☐Mailing ☐Website ☐Newspaper ☐Friend ☐Message Board ☐ Other	□ M	☐ White ☐ Latino ☐ Black ☐ American Indian/Alaskan Native ☐ Asian Pacific Islander ☐ Other
Please Print Dennis + Jeanne Woolman	Address 4 S. 16) Ave City City/Zip 68/35	Owner	Mailing	Ø Ø ØF	White Latino Black American Indian/Alaskan Native Asian Pacific Islander Other
Andy Schlosser	Address 16915 I St. City/Zip Omaha 68135	Owner	Mailing ☐Website ☐Newspaper ☐Friend ☐Message Board ☐ Other	<b>≨</b> M □ F	White
Please Print LINDA RAY	Address 17458 T ST City/Zip 68135	OWNER		□ M ØF	White ☐ Latino ☐ Black ☐ American Indian/Alaskan Native ☐ Asian Pacific Islander ☐ Other
Please Print	Address City/Zip			□ M □ F	□ White    □ Latino    □ Black     □ American Indian/Alaskan Native     □ Asian Pacific Islander     □ Other



# Public Hearing - May 11, 2017

Name	Contact Information	Interest (Property Owner, Government Official,	Owner, Please Check Appropriate Boxes			
		or Interested Citizen)	Notification	Sex	Ethnicity	
Grzy Meyer	Address 2512 5. 146 th  City/Zip 68 136	Property	□ Mailing       □ Website         □ Newspaper       □ Friend         □ Message Board       □ Other	DM F	☐ White ☐ Latino ☐ Black ☐ American Indian/Alaskan Native ☐ Asian Pacific Islander ☐ Other	
Nancy Anderson	Address 701 S. 167 St City/Zip 68136		Mailing       □Website         Newspaper       □Friend         Message Board       □ Other	□ M □	White ☐ Latino ☐ Black ☐ American Indian/Alaskan Native ☐ Asian Pacific Islander ☐ Other	
Tom McMorrow	Address 4506 S. 174 Ave City/Zip Omaha NE 68135	Property	☑fMailing	Q-M □ F	☐ White ☐ Latino ☐ Black ☐ American Indian/Alaskan Native ☐ Asian Pacific Islander ☐ Other	
Please Print BRAD MILL ARD	Address 16831 Lekoside Hills Plaza City/ZipOmm NE 68130	Papiral	Mailing   Website   Newspaper   Friend   Other	ÆM □ F	White	
Jonathan Weiss	Address	Property		⊠M □F	<ul><li>☑ White</li><li>☐ Latino</li><li>☐ Black</li><li>☐ American Indian/Alaskan Native</li><li>☐ Asian Pacific Islander</li><li>☐ Other</li></ul>	
Please Print Thomas Comerford	Addrace	Property	☐ Mailing ☐ Website ☐ Newspaper ☐ Friend ☐ Message Board ☐ Other	ØM □ F	White ☐ Latino ☐ Black ☐ American Indian/Alaskan Native ☐ Asian Pacific Islander ☐ Other	
Please Print	Address  City/Zip			□ M □ F	☐ White ☐ Latino ☐ Black ☐ American Indian/Alaskan Native ☐ Asian Pacific Islander ☐ Other	
Please Print	Address  City/Zip			□ M □ F	□ White    □ Latino    □ Black     □ American Indian/Alaskan Native     □ Asian Pacific Islander     □ Other	



# Public Hearing - May 11, 2017

Name	Name Contact Information Interest (Property Owner, Government Official, or Interested Citizen)	(Property Owner,	Please Check Appropriate Boxes		
, manio		Notification	Sex	Ethnicity	
Kim of Tim Almgran	Address 16761 Francecy City/Zip	ewner	Mailing	ŽÍM DŽF	Mhite ☐ Latino ☐ Black ☐ American Indian/Alaskan Native ☐ Asian Pacific Islander ☐ Other
Piease Print Jake + Shea Willems	Address (404 S. 167th Ave	Owner	Mailing   Website   Newspaper   Friend   Message Board   Other	<b>M D</b>	White ☐ Latino ☐ Black ☐ American Indian/Alaskan Native ☐ Asian Pacific Islander ☐ Other
Please Print	Address  Cily/Zip		☐ Mailing       ☐ Website         ☐ Newspaper       ☐ Friend         ☐ Message Board       ☐ Other	□ M □ F	☐ White ☐ Latino ☐ Black ☐ American Indian/Alaskan Native ☐ Asian Pacific Islander ☐ Other
Please Print	Address  City/Zip			_м _ F	☐ White ☐ Latino ☐ Black ☐ American Indian/Alaskan Native ☐ Asian Pacific Islander ☐ Other
Please Print	Address City/Zip			□ M □ F	White
Please Print	Address  City/Zip		☐Mailing ☐Website ☐Newspaper ☐Friend ☐Message Board ☐ Other	□ M □ F	☐ White ☐ Latino ☐ Black ☐ American Indian/Alaskan Native ☐ Asian Pacific Islander ☐ Other
Please Print	Address  City/Zip		☐Mailing ☐Website ☐Newspaper ☐Friend ☐Message Board ☐ Other	□ M □ F	☐ White ☐ Latino ☐ Black ☐ American Indian/Alaskan Native ☐ Asian Pacific Islander ☐ Other
Please Print	Address  City/Zip		☐Mailing ☐Website ☐Newspaper ☐Friend ☐Message Board ☐ Other	□ M □ F	□ White    □ Latino    □ Black     □ American Indian/Alaskan Native     □ Asian Pacific Islander     □ Other



# Public Hearing - May 11, 2017

Name	Contact Information (Prop	Interest (Property Owner,	Please Check Appropriate Boxes		
		Government Official, or Interested Citizen)	Notification	Sex	Ethnicity
Wendy Nelson	17105 Walnut Cr. City/Zip Omaha 68130	property		□ M Ø F	White Latino Black American Indian/Alaskan Native Asian Pacific Islander Other
FO FICENEC	Address JUSNAU City D MALM UF LS135	PISKNY	□ Mailing       □ Website         □ Newspaper       □ Friend         □ Message Board       □ Other	□ M □ F	☐ White ☐ Latino ☐ Black ☐ American Indian/Alaskan Native ☐ Asian Pacific Islander ☐ Other
Roxane Hipwell	16520 M St. 16520 M St. City/Zip maka Ne 68135	Property Owder	☐Mailing ☐Website ☐Newspaper ☐Friend ☐Message Board ☐ Other	□ M □ F	☐ White ☐ Latino ☐ Black ☐ American Indian/Alaskan Native ☐ Asian Pacific Islander ☐ Other
Barny Herout	Address 16072 Spring 5+. Omahu NE 68130 City/Zip	so yness		шм □ F	☐ White ☐ Latino ☐ Black ☐ American Indian/Alaskan Native ☐ Asian Pacific Islander ☐ Other
Shown Peters	Address 1605 S 170th St. City/Zip 68130, Omeha Ne	Property		<b>Б</b> М П F	White ☐ Latino ☐ Black ☐ American Indian/Alaskan Native ☐ Asian Pacific Islander ☐ Other
Chris Moulton	Address 16835 Pine Street Omahor, NE 68130	Property Owner		D F	☐ White ☐ Latino ☐ Black ☐ American Indian/Alaskan Native ☐ Asian Pacific Islander ☐ Other
Mett Selinger	Address 44/8 51735154. 68135 City/Zip	one		<b>⊠</b> M □ F	White
Please Prini ROJutto	Address 16757 GOLD SL City/Zip	Properly		<b>⊠</b> M □ F	White Latino Black American Indian/Alaskan Native Asian Pacific Islander Other



## Public Hearing - May 11, 2017

Name	Contact Information	Interest (Property Owner, Government Official,	Please 0	Please Check Appropriate Boxes			
	Committee in the Committee in the Committee in Committee	or Interested Citizen)	Notification	Sex	Ethnicity		
Jeff Hamil	4309 S. 169th Cr. City/Zip naha, NECS135	Property Owner	☐Mailing ☐Website ☐Newspaper ☐Friend ☐Message Board ☐ Other	<b>Ø</b> M □ F	☐ White ☐ Latino ☐ Black ☐ American Indian/Alaskan Native ☐ Asian Pacific Islander ☐ Other		
Please Print  TRISH  Spencer	Address 17031 Shirley City/Zip 68130	Property		D <sub>M</sub>	White Latino Black American Indian/Alaskan Native Asian Pacific Islander Other		
GARY Spencer	Acoress	Property		i⊋m □ F	☐ American Indian/Alaskan Native ☐ Asian Pacific Islander ☐ Other		
Please Print SANDRA ACG KAZZINO	Address 16715 L St City/Zip Omaha 68135	Property Owner		□ M ☑ F	☐ White ☐ Latino ☐ Black ☐ American Indian/Alaskan Native ☐ Asian Pacific Islander ☐ Other		
GAYIEN ME Cutch 50N	Address 6518 PopplETON AUE  OMAHA, NE  City/Zip	PROPERTY		⊠M □ F	White		
Frank Talarico	16505 Pine St. City/Zip Omaha 68130	Property Owner	☐Mailing ☐Website ☐Newspaper ☐Friend ☐Message Board ☐ Other	<b>⊠</b> M □ F	White Latino Black American Indian/Alaskan Native Asian Pacific Islander Other		
Dan & Mary Fearce	Address 16760 K Circle City/Epmaha NE	Propertyl	☐Mailing ☐Website ☐Newspaper ☐Friend ☐Message Board ☐ Other	X M X F	White		
MICHAEL WEAR	Address 12465 KARTEN ST City/Zip 68135	property		<b>Ď</b> M □ F	₩hite       Latino       Black         American Indian/Alaskan Native         Asian Pacific Islander         Other		



# Public Hearing - May 11, 2017

Name	Contact Information	Interest (Property Owner,	Please Check Appropriate Boxes		
		Government Official, or Interested Citizen)	Notification	Sex	Ethnicity
GARIL PINK	Address 33035/68 City/Zip		□ Mailing           □ Website             □ Newspaper           □ Friend             □ Message Board           □ Other	□ M □ F	☐ White ☐ Latino ☐ Black ☐ American Indian/Alaskan Native ☐ Asian Pacific Islander ☐ Other
Please Print  Jeff Marzler  Linda Metzler  Please Print	Address 15-13 5, 170714 City/Zip	PROPERTY	□ Mailing       □ Website         □ Newspaper       □ Friend         □ Message Board       □ Other	<b>⊠</b> M □ F	
Please Print- ROSALIZ HUNTER	Address 16729 Pappleton AU City/Zip		Mailing       Website         Newspaper       Friend         Message Board       Other	□ M ⊠F	White
Please Print StEDE Cofeland	Address 16804 N. CIRCLE	TROPERTY	Mailing Website Newspaper Friend Message Board Other	□M , ② F	White ☐ Latino ☐ Black ☐ American Indian/Alaskan Native ☐ Asian Pacific Islander ☐ Other
Marjorie Davis	Address 16866 K St City/Zip Omaha . 68135	projecty	Mailing	□ M ♀ F	
Bruce Acquazzin	Address	Property	☐Mailing ☐Website ☐Newspaper ☐Friend ☐Message Board ☐ Other	Ä □ F	White Latino Black American Indian/Alaskan Native Asian Pacific Islander Other
BRIAN HOFFNAMH	Address 4951 S. 114th AVE City/Zip	PROPERTY		M O F	☐ White ☐ Latino ☐ Black ☐ American Indian/Alaskan Native ☐ Asian Pacific Islander ☐ Other
Please Print  CERALD D R4E	Address 16611 POPPLET AVE	PROPER YY OWNER	□Mailing     □Website       □Newspaper     □Friend       □Message Board     □ Other	□ M □ F	☐ White ☐ Latino ☐ Black ☐ American Indian/Alaskan Native ☐ Asian Pacific Islander ☐ Other



## Public Hearing - May 11, 2017

Name	Contact Information	Interest (Property Owner,	Please Check Appropriate Boxes		
Wallie	Contact mormation	Government Official, or Interested Citizen)	Notification	Sex	Ethnicity
Please Print USSANDIZULA	Address 351/ S.168TLSL City/Zip	Prop. OWPR.	Mailing	ØM □F	White Latino Black American Indian/Alaskan Native Asian Pacific Islander Other
AVILLEN )120NA	Address 2511 5-168 City/Zip	prop OUNR	Mailing	□M ØF	
Please Print Dan MaschKa	Address 17010 M S+. City/Zip	Prop Owner	□Mailing       □Website         □Newspaper       □Friend         △Message Board       □ Other	Æ]M □F	☐ White ☐ Latino ☐ Black ☐ American Indian/Alaskan Native ☐ Asian Pacific Islander ☐ Other
Please Print  CHUCK SKOUMA	Address 16727 MARIHU CIR City/Zip MARIH	propoues	Mailing       Website         Newspaper       Friend         Message Board       Other	□ M □ F	☐ White ☐ Latino ☐ Black ☐ American Indian/Alaskan Native ☐ Asian Pacific Islander ☐ Other
Richard Pallat	Address 17053 M St City/Zip O Maha			ÅM □ F	₩hite
Please Print Sam Gillepe	Address  Lakejide Hospital  City/Zip	Office aver	☐Mailing ☐Website ☐Newspaper ☐Friend ☐ Other	DW F	☐ White ☐ Latino ☐ Black ☐ American Indian/Alaskan Native ☐ Asian Pacific Islander ☐ Other
Please Print Nancy Ti ET SORT	Address 1605 S. 171 CIR City/Zip	Prop Owner	☐Mailing ☐Website ☐Newspaper ☐Friend ☐Message Board ☑ Other	□ M Ø¢F	□ Mhite    □ Latino    □ Black     □ American Indian/Alaskan Native     □ Asian Pacific Islander     □ Other
Please Print 1  A WAVITE	Address	Jap Own	☐Mailing ☐Website ☐Newspaper ☐Friend ☐Message Board ☐ Other	☐M □ F	☐ White ☐ Latino ☐ Black ☐ American Indian/Alaskan Native ☐ Asian Pacific Islander ☐ Other



### Public Hearing - May 11, 2017

Name	Contact Information	(Property Owner,	Please C	ropriate Boxes	
JEDANIS TOT	e mateur des propositions de de mateur de la m	Government Official, or Interested Citizen)	Notification	Sex	Ethnicity
Rick & Carol Copeland	Address 2603 South 166 Circle Omaha, NE 68130 Cily/Zip	Propertyöwnen HOAPresidon	☐Mailing ☐Website ☐Newspaper ☐Friend ☐Message Board ☐Other	ASM QF	White ☐ Latino ☐ Black ☐ American Indian/Alaskan Native ☐ Asian Pacific Islander ☐ Other
BIZZAN HAIZTEERIN	Address 16804 I CIROLE	, PRGPENTY OWNER	☐ Mailing       ☐ Website         ☐ Newspaper       ☐ Friend         ☐ Message Board       ☒ Other	M D F	₩ White
Grey Larassum	Address 16772 M Civile Omana NE 68135	propert)	☐Malling ☐Website ☐Newspaper ☐Friend ☐Message Board ☐ Other	□ M □ F	☐ White ☐ Latino ☐ Black ☐ American Indian/Alaskan Native ☐ Asian Pacific Islander ☐ Other
Please Print  Jim + DONNA STEELE	Address 2305 S. 168 ST Cily/Zip OMA HA	Owner	Mailing   Website   Newspaper   Friend   Other	M DZF	White
Please Print Katharine Olson	5809 S 174h St.	Owner		□M ⊠F	☑ White ☐ Latino ☐ Black ☐ American Indian/Alaskan Native ☐ Asian Pacific Islander ☐ Other
ROGER BARGSTAUT	City/Zip (MAHA / 68 (38) Address		Mailing Newspaper ☐ Friend ☐ Message Board ☐ Other	₽M □F	☑Vhite
Please Print Plic hard Baiter	19627 Sherley City/Zip	2 aves	□Mailing     □Website       □Newspaper     □Friend       □Message Board     ☑Other	M □ F	☐ White ☐ Latino ☐ Black ☐ American Indian/Alaskan Native ☐ Asian Pacific Islander ☐ Other
Audrey Morton	Address 9447 Cinnamon Di City/Zip (08136	Citizen	□Mailing     □Website       □Newspaper     □Friend       ■Message Board     □ Other	□ M ÆDF	White ☐ Latino ☐ Black ☐ American Indian/Alaskan Native ☐ Asian Pacific Islander ☐ Other



### Public Hearing - May 11, 2017

Name	Contact Information	Interest (Property Owner, Government Official,				
17-02-1771-0-00-544		or Interested Citizen)	Notification	Sex	Ethnicity	
Please Print SANDY MARCUZZO MONDO MARCUZZO	Address 16612 Holmes St. Omaha, 68135	citizen	□Mailing       □Website         □Newspaper       □Friend         □Message Board       □ Other	□ M □ F	☐ White ☐ Latino ☐ Black ☐ American Indian/Alaskan Native ☐ Asian Pacific Islander ☐ Other	
Picase Print Cal Wamre Anna Mae Wamse	16810 I Circle Omaka, 68135	citizen		□ M □ F	White Latino Black American Indian/Alaskan Native Asian Pacific Islander Other	
Please Print CARIUS EDCHORAH MASPONS	Address 1730 S.166 CLR OMATTA, N.E. 6813D City/Zip	ow wer	■Mailing	<u>⊟</u> -M □ F	White	
Curt & Joni Largent	Address 16760 I Circle ancehoe, NE Gity/Zip 68135	owner	Mailing	⊠ M ⊠.F	White	
Tom FURNE	Address 5011 S. 172nl St. Omoha NE 63135 City/Zip	owner'	□ Website     □ Newspaper    □ Friend     □ Message Board    □ Other	Ø∰ □ F	☐ Latino ☐ Black ☐ American Indian/Alaskan Native ☐ Asian Pacific Islander ☐ Other	
Sieve & Sheri 40	Address 16076 FREDERIC	SWHER	Website   Website   Newspaper   Friend   Other	<u>Б</u> м <b>У</b>	☐ Latino ☐ Black ☐ American Indian/Alaskan Native ☐ Asian Pacific Islander ☐ Other	
Paul Watson	Address 17367 4 5T  Omaha 68135  City/Zip		☐Mailing ☐Website ☐Newspaper ☐Friend ☐Message Board ☐ Other	⊠M □F	☑ White ☐ Latino ☐ Black ☐ American Indian/Alaskan Native ☐ Asian Pacific Islander ☐ Other	
Charlenet Tim Liesveld	Address 16526 MS+ Omaha, NE 68135		☐Mailing ☐Website ☐Newspaper ☐Friend ☐Other	DIM NF	White ☐ Latino ☐ Black ☐ American Indian/Alaskan Native ☐ Asian Pacific Islander ☐ Other	



## Public Hearing - May 11, 2017

Name	Contact Information	Interest (Property Owner,	Please 0	ropriate Boxes	
0.4000000.000000	1900/1940 - * 1900/190 300 200 (1904/1906) 1970 (1905) 1970 (1906/1906) 1970	Government Official, or Interested Citizen)	Notification	Sex	Ethnicity
Please Print Matt Burke	Address 10253 Holmes St. City/Zip	property		⊠M □F	White
Steve Pedovsen	Address 1665 Casfela -	( )	☐Mailing ☐Website ☐Newspaper ☐Friend ☐Message Board ☐ Other	M □ F	
Sharleen Bell	Address  /6959 I ST  City/Zip	(1		□ M ⊠ F	White □ Latino □ Black □ American Indian/Alaskan Native □ Asian Pacific Islander □ Other
SBARN	Address  LGGG PINE ST  City/Zip	geng		□ M ÆF	White
Please Print Exit Stufd(mann	Address 4311 S. 164+h AVE (ir	ermen		□¶M □ F	Mark
EWa Roth	5726 So.16951.	owner		□M XIF	White ☐ Latino ☐ Black ☐ American Indian/Alaskan Native ☐ Asian Pacific Islander ☐ Other
Please Print GEORGE + JAN OHLSSON	SGOS S 170 ST	OWN	☐ Mailing       ☐ Website         ☐ Newspaper       ☐ Friend         ☑ Message Board       ☐ Other	Ø. ₩	₩hite
Please Print Potrice Pirsel	Address 4309 S. 169th Gr City/Zip	Property	☐ Mailing ☐ Website ☐ Newspaper ☐ Friend ☐ Other	□ M □ F	☐ White ☐ Latino ☐ Black ☐ American Indian/Alaskan Native ☐ Asian Pacific Islander ☐ Other



## Public Hearing - May 11, 2017

Name Contact Information		Interest (Property Owner,	Please Check Appropriate Boxes		
		Government Official, or Interested Citizen)	Notification	Sex	Ethnicity
Norma Wiese	2784 Lo. 165 Ave City/ZinOmaha 68/30	Prop Own	Mailing   Website   Newspaper   Friend   Other	□ M <del>/</del> F	White
Sue Few	16953 I St City/Zi Dmaha 68135	Prop Own	☐Mailing ☐Website ☐Newspaper ☐Friend ☐Message Board ☐ Other	□ M DXF	
Here Fels	16953 I St City/Dontha 68135	Prop Own.	□Mailing       □Website         □Newspaper       □Friend         ☑Message Board       □ Other	□ M □ F	☐ White ☐ Latino ☐ Black ☐ American Indian/Alaskan Native ☐ Asian Pacific Islander ☐ Other
Please Print Sarah Shackel-ford	Address Audreast	frogaen		□ M 风F	White ☐ Latino ☐ Black ☐ American Indian/Alaskan Native ☐ Asian Pacific Islander ☐ Other
Please Print Srian Smoth	City/Zip 68136  Address 6916 South 177 m Street	fragaen Hospital	Mailing Website Newspaper Friend Message Board Other	M □ F	White Latino Black American Indian/Alaskan Native Asian Pacific Islander Other
Please Print Roxume Swith	Gily/Zip Omana NE Coll36	Propouner		□ M F	White Latino Black American Indian/Alaskan Native Asian Pacific Islander Other
Please Print Len Chang	2859 S, 168th Stract. Cily/Zip Omnha, NE 68130	Owner		⊠M □ F	☐ White ☐ Latino ☐ Black ☐ American Indian/Alaskan Native ☐ Asian Pacific Islander ☐ Other
Poese Print DONG HELLER	Address 1311 S 163RP AUR 1311 S 163RP AUR OMHIHH; WE G8130 Cily/Zip	OWNER		ÆM □ F	White



# Public Hearing - May 11, 2017

Name	Contact Information (Property Ov	Interest (Property Owner,			
		or Interested Citizen)	Notification	Sex	Ethnicity
Planse Print CANL + HECEN FOSCO	Address 29 S. 16 CR City/Zip @8130	OWNER	☐Mailing     ☐Website       ☐Newspaper     ☐Friend       ☐Message Board     ☐Other	□-M □-F	☐ White ☐ Latino ☐ Black ☐ American Indian/Alaskan Native ☐ Asian Pacific Islander ☐ Other
Flease Print FINE ERWIN	1822 So 169 CIK city/Zip Emaha 68130	ow ner	Mailing       Website         Newspaper       Friend         Message Board       →Other	□M ;Q(F	☐-White ☐ Latino ☐ Black ☐ American Indian/Alaskan Native ☐ Asian Pacific Islander ☐ Other
Scott & Lindy Meyer	Address 16805 M Circle City/Zip 68135	Owner	Mailing   Website   Newspaper   Friend   Message Board   Other	□ M □ F	☐ White ☐ Latino ☐ Black ☐ American Indian/Alaskan Native ☐ Asian Pacific Islander ☐ Other
Please Print Tim Schulz	Address 1912 16 Ton Have Cin City/Zip 68130	Ouner	Mailing Website Newspaper Friend Message Board Other	□ M □ F	☐ White ☐ Latino ☐ Black ☐ American Indian/Alaskan Native ☐ Asian Pacific Islander ☐ Other
Please Print Bob Gjere	Address 16615 Vinton Cr City/Zip 68130	y war		□ M □ F	☐ White ☐ Latino ☐ Black ☐ American Indian/Alaskan Native ☐ Asian Pacific Islander ☐ Other
Dan Boten	16716 L ST City/Zip 68135	Owner	☐ Mailing ☐ Website ☐ Newspaper ☐ Friend ☐ Other	ØM □ F	₩hite
Gena Benson	Address 1924 S. 167th Auc (w Cily/Zip 68130	Owner	Mailing Website Newspaper Friend Message Board Other	□ M ØF	□ Mhite    □ Latino    □ Black     □ American Indian/Alaskan Native     □ Asian Pacific Islander     □ Other
Please Print	Address 1123 5 17657  Gily/Zip Omason, NE	Ownet		ØM □F	□ White    □ Latino    □ Black     □ American Indian/Alaskan Native     □ Asian Pacific Islander     □ Other



### Public Hearing - May 11, 2017

Name	Contact Information	Interest (Property Owner,	Please Check Appropriate Boxes			
TTG.III C		Government Official, or Interested Citizen)	Notification	Sex	Ethnicity	
Please Print William & Connie Lovejoy	Address 3630 S. 168 City/Zip 68130	Propowner	Mailing   Website   Newspaper   Friend   Other	M □ F	White	
Larry Koulosky	Address 16701 Rolling Ridge Rd City/Zip 68135	Propowner		ÆM □ F	□ Mhite    □ Latino    □ Black    □ American Indian/Alaskan Native    □ Asian Pacific Islander    □ Other	
Joanne Gaines	Address 16317 C St. City/Zip 68130	property	☐Mailing ☐Website ☐Newspaper ☐Friend ☐Message Board ☐ Other	□ M 1521.F	Multe Latino Black American Indian/Alaskan Native Asian Pacific Islander Other	
Seth Holbrook	Address 2626 South 167th Ave Cir. City/Zip Omaha 68130	Owner	□Mailing       □Website         □Newspaper       □Friend         □Message Board       ☑ Other	ØM □F	White ☐ Latino ☐ Black ☐ American Indian/Alaskan Native ☐ Asian Pacific Islander ☐ Other	
Please Print Steven & Jessica Williams	Address 1417 5 163rd Ace City/Zip OmahalNE	twiner		D M	White ☐ Latino ☐ Black ☐ American Indian/Alaskan Native ☐ Asian Pacific Islander ☐ Other	
Please Print  Grant 9 Johanna  Hon	Address 16817 Ordard Are City/Zip Omahn 68135	owner	Mailing	<b>⊠</b> M □ F	☐ White ☐ Latino ☐ Black ☐ American Indian/Alaskan Native ☐ Asian Pacific Islander ☐ Other	
Matt Jensen	16593 Cedar Circle City/Zip Omaha NE	owner	Mailing   Website   Newspaper   Friend   Message Board   Other	□ M □ F	White ☐ Latino ☐ Black ☐ American Indian/Alaskan Native ☐ Asian Pacific Islander ☐ Other	
Please Print Pave Bartholes	16632 Frances City/Zip 68130	c1 (1		<b>Æ</b> M □ F	Mite ☐ Latino ☐ Black☐ American Indian/Alaskan Native☐ Asian Pacific Islander☐ Other	



# Public Hearing - May 11, 2017

Name	Contact Information	Interest (Property Owner, Government Official,	erty Owner, Please Check Appropriate Boxes		
	- A	or Interested Citizen)	Notification	Sex	Ethnicity
Please Print Kathy Trabold	Address 16611 HICKORY ST  City/Zip Omly N=68130  Address	Roperty	Mailing       □Website         □Newspaper       □Friend         □Message Board       □Other         □In       □In	□ M DF	White
Grery Whalen	Address 16305 Valley St. On a he 68130 City/Zip	Property Owner	□ Mailing       □ Website         □ Newspaper       □ Friend         ☑ Message Board       □ Other	Ø;M □ F	Mhite ☐ Latino ☐ Black ☐ American Indian/Alaskan Native ☐ Asian Pacific Islander ☐ Other
Please Print  CHRIS ERICKSON	Address  16755 FRANCES ST.  City/Zip OMAHA, NE 68130	Paux RETY OWNER	Mailing	⊠ M □ F	White
CIREO Yourn	Address 17017 KS+.  City/Zip Onether 68138  Address	Gunt/prop Own		ÆM □ F	□ Mhite    □ Latino    □ Black    □ American Indian/Alaskan Native    □ Asian Pacific Islander    □ Other
JULIE HOUSE	16766 MCIR. City/Zip 68135	prop	Mailing   Website   Newspaper   Friend   Message Board   Other	□ M MF	White
Nancy Silligman	Address 15814 Emiline Omaha, NE 68136 City/Zip	Interested Citizen/ Property Owner		□M <del>□</del> F	□ White □ Latino □ Black □ American Indian/Alaskan Native □ Asian Pacific Islander □ Other
Adam Christiansen	Address 17854 Cillian St. Cily/Zip Ongha, NE 68136	Interested Citizen	Mailing	ØM □ F	White
Please Print Tim Lit Shill	Address 14315 Addams A  Lity Zip Owalla 48135	property		М Ф	



## Public Hearing - May 11, 2017

Name	Contact Information	Interest (Property Owner,	Please Check Appropriate Boxes			
Name		Government Official, or Interested Citizen)	Notification	Sex	Ethnicity	
Cindy Peterson	Address 3536 SO 168 St City/Zip Omaha 68130	Pro owner	Mailing   Website   Newspaper   Friend   Other	□ <sub>M</sub> P	☑ White ☐ Latino ☐ Black ☐ American Indian/Alaskan Native ☐ Asian Pacific Islander ☐ Other	
Mic + Ang Buethrer	Address 16829 MCir City/Zip Omcha 108135	Proponer		M M F	White	
CHIP RIFOMANN	Address  4221 So 174 St  City/Zip 0 68135	P. O.	☐Mailing       ☐Website         ☑Newspaper       ☐Friend         ☑Message Board       ☐ Other	⊠ M □ F	Mhite ☐ Latino ☐ Black ☐ American Indian/Alaskan Native ☐ Asian Pacific Islander ☐ Other	
Beth Clark-Sledge	Address S 1/ eD+ 1.1-	OWNER	Mailing   Website   Newspaper   Friend   Other	Z F	White Latino Black American Indian/Alaskan Native Asian Pacific Islander Other	
Please Print Peter Becker	S426 S. 1644 St Opnaha NE 68135 Cilvizio	Owner	Mailing Website  Newspaper Friend  Message Board Other	ØM F	White ☐ Latino ☐ Black ☐ American Indian/Alaskan Native ☐ Asian Pacific Islander ☐ Other	
Please Print  MARK GRIFFIN	Address 3121 S 169TH RAZA City/Zip OMAHA, NE 68130	OWNER	Mailing	M □ F	White	
Please Print AND He Beake	Address 4175, 1674 Ave. Circle 68130	OWNE	☐Mailing ☐Website ☐Newspaper ☐Friend ☐Message Board ☐ Other	□ M ☑ F	White ☐ Latino ☐ Black ☐ American Indian/Alaskan Native ☐ Asian Pacific Islander ☐ Other	
Dawn Dieg	Address 15017 Cedar Civ Omahe 68144	Int. Cinaus	☐Mailing ☐Website ☐Newspaper ☐Friend ☐Message Board ☐ Other	□ M Þ F	™ White	



# Public Hearing - May 11, 2017

Name	Contact Information	(Property Owner,	rty Owner, Please Check Appropriate Boxes		
50 (50 mg) - 3 (50 mg)		Government Official, or Interested Citizen)	Notification	Sex	Ethnicity
ADAM MOTZKO	Address 2909 Legacy Commons Plaza # 309 City/Zip Ornaha 68/30 Address	Pusident	Mailing	∭ M □ F	
Luta Pleiss	16815 ICIV Omaha 42135	Sweet	Mailing	□ M PAF	White
Please Print  Please Print  Please Print	Address [ lele 46 DORCAS CIR City/Zip LOS130	PROP		⊠.M IXF	☐ White ☐ Latino ☐ Black ☐ American Indian/Alaskan Native ☐ Asian Pacific Islander ☐ Other
Den:s Gilbert	Address 5023 51715 Aug Omalia 68135 City/Zip	Owner	☐Mailing ☐Website ☐Newspaper ☐Friend ☐Message Board ☐ Other	M F	White
BILL YIMAR ILYN REECE	Address 16604 CEDAR CIR. City/Zip DM AHA, NE	OWNER		<mark>Д</mark> М Д F	□ Latino □ Black     □ American Indian/Alaskan Native     □ Asian Pacific Islander     □ Other
Please Print  DON  SCHAEFER	Address 16621 X St City/Zij Churcha 69/35	owner	Mailing	M □ F	₩hite
BOBSCUDDEN	Address 16531 MONROE ST OMala, NE68135 City/Zip		Mailing   Website   Newspaper   Friend   Other	□ M □ F	
Mari John	Address 16321 Holmes St City/Zip Omaha 68135	owner	Majling   Website   Newspaper   Friend   Other	□ <sub>M</sub>	☐ White ☐ Latino ☐ Black ☐ American Indian/Alaskan Native ☐ Asian Pacific Islander ☐ Other



### Public Hearing - May 11, 2017

Name	Contact Information	Interest (Property Owner, Government Official,	Please Check Appropriate Boxes		
and the desired	2 = 3 · · · · · · · · · · · · · · · · · ·	or Interested Citizen)	Notification	Sex	Ethnicity
Please Print Many Curran	Address 17204 O Street Omkha 68135 Cily/Zip	Prop Owner		□ M Dyf	
ElizaBeth Buchol-	Address 16517 Hickory S  City/Zip Omaha NE 6813	+ Prop. Own	Mailing	□ M DkF	White ☐ Latino ☐ Black ☐ American Indian/Alaskan Native ☐ Asian Pacific Islander ☐ Other
Donald Bencket	124/ South 169th St Cilimaha, NE 68130		Mailing	M □ F	☐ White ☐ Latino ☐ Black ☐ American Indian/Alaskan Native ☐ Asian Pacific Islander ☐ Other
Sherri Alvarez	Address 17001 4 St. Omah 68135 Cily/Zip	prop. Owner	Mailing       Website         Newspaper       Friend         Message Board       Other	□ M	☐ White ☐ Latino ☐ Black ☐ American Indian/Alaskan Native ☐ Asian Pacific Islander ☐ Other
Rathy & ChuckKirchn	Address - CC - C -	-5.	□ Mailing       □ Website         □ Newspaper       □ Friend         □ Message Board       □ Other	□ M □ F	☐ White ☐ Latino ☐ Black ☐ American Indian/Alaskan Native ☐ Asian Pacific Islander ☐ Other
LeeAnn Griffin	3121 So. 169th Omaha, NE Plazy		☐Mailing ☐Website ☐Newspaper ☐Friend ☐Message Board ☐ Other	□ M 12 F	☐ White ☐ Latino ☐ Black ☐ American Indian/Alaskan Native ☐ Asian Pacific Islander ☐ Other
John Pavalis	Address 16822 Poppleton Emolor 68136	Prop Over	☐ Mailing ☐ Website ☐ Newspaper ☐ Friend ☐ Other	M D F	☐ White ☐ Latino ☐ Black ☐ American Indian/Alaskan Native ☐ Asian Pacific Islander ☐ Other
Please Print  JERRY EDERSON	Address 16815 L CIRCLE DAMANA 68135	-		□ M □ F	☐ White ☐ Latino ☐ Black ☐ American Indian/Alaskan Native ☐ Asian Pacific Islander ☐ Other



### Public Hearing - May 11, 2017

Name	Contact Information	Interest (Property Owner, Government Official,	Owner, Please Check Appropriate Bo		propriate Boxes
		or Interested Citizen)	Notification	Sex	Ethnicity
Please Print Kendra Anderson	Address 5002 5 1694 Ave Cir 68135 City/Zip	PO	Mailing       □Website         □Newspaper       □Friend         Message Board       □Other	□м	<ul><li>☑ White</li><li>☐ Latino</li><li>☐ Black</li><li>☐ American Indian/Alaskan Native</li><li>☐ Asian Pacific Islander</li><li>☐ Other</li></ul>
TIM TRABOLD	Address 16611 Hickory  City/Zip (08130	PO	☐Mailing ☐Website ☐Newspaper ☐Friend ☐Message Board ☐ Other	<b>P</b> M	₩ White
Please Print  RICHARD TSALER	City/Zip (8130 Address 36/1 50/6877 City/Zip (8130	Po		DF	
Please Print  DAU D HAS 4A NGF	Address 2317 Roily/Zip S 166TH ST	PO		M □ F	White ☐ Latino ☐ Black ☐ American Indian/Alaskan Native ☐ Asian Pacific Islander ☐ Other
Lerry PETERSON	Address 16815 L Cí City/Zip	PO	Mailing   Website   Newspaper   Friend   Other	□ M ⊠ F	White
TERRY PETERSON	Address 16815 L Cc	PO		⊠M □ F	White ☐ Latino ☐ Black ☐ American Indian/Alaskan Native ☐ Asian Pacific Islander ☐ Other
J.m Loyet	Address 17405 Hickory Cir	Po	Mailing	⊠M □F	White
Please Print Charlotte Karre	Address  2003 S. 163rd Civ.  City/Zip	travel on 1654h		D2013 F225	☑ White    ☐ Latino    ☐ Black     ☐ American Indian/Alaskan Native     ☐ Asian Pacific Islander     ☐ Other



# Public Hearing - May 11, 2017

Name	Contact Information	(Property Owner,	Please Check Appropriate Boxes		
		Government Official, or Interested Citizen)	Notification	Sex	Ethnicity
Scott Krzyzgrowski Please Print	16615 Ehlers St Cily/Zil OmahalE 68135	PO	Mailing	<b>⊠</b> -м □ F	
Please Print NICK PETERSOIL	Address 3536 South 1682 ST City/Zip Omcha, NE 68130	PO	Mailing	⊠ M □ F	<ul><li>☑ White ☐ Latino ☐ Black</li><li>☐ American Indian/Alaskan Native</li><li>☐ Asian Pacific Islander</li><li>☐ Other</li></ul>
BILL Essington	Address 9607, S. 17320 St Cily/Zip Omaha NE 68136	IC	☐Mailing ☐Website ☐Newspaper ☐Friend  Message Board ☐ Other		White ☐ Latino ☐ Black ☐ American Indian/Alaskan Native ☐ Asian Pacific Islander ☐ Other
Please Print SUR SAMP	Address  City/Zip		□Mailing     □Website       □Newspaper     □Friend       □Message Board     □ Other	□ M □ F	☐ White ☐ Latino ☐ Black ☐ American Indian/Alaskan Native ☐ Asian Pacific Islander ☐ Other
Melody Nebesnat	17246 Orchard Ave City/Zip Omaha 68135			□ M □ F	☐ White ☐ Latino ☐ Black ☐ American Indian/Alaskan Native ☐ Asian Pacific Islander ☐ Other
M. BRENT ANDRESON	Address 4113 S. 174th St. OMBHB 68135 City/Zip		Mailing	M □ F	White
Nancy Wojetk	16317 Bancroftst		Mailing   Website   Newspaper   Friend   Other	O <sub>M</sub> f	White ☐ Latino ☐ Black ☐ American Indian/Alaskan Native ☐ Asian Pacific Islander ☐ Other
Please Print  Barb King	1486 S 167 Aug. City/Zip	PO		□ M ဩ∕F	₩Mite



### Public Hearing - May 11, 2017

Name	Contact Information	Interest (Property Owner, Government Official	(Property Owner, Government Official.		
		or Interested Citizen)	Notification	Sex	Ethnicity
Robin & Gary Daraly	City/Zip	Owner	☐Mailing ☐Website ☐Newspaper ☐Friend ☐Message Board ☐ Other	□ M  X F	White
Revision Nelson	Address  505 S [7] (ir  City/Zip	dwer		ØM □ F	White Latino Black American Indian/Alaskan Native Asian Pacific Islander Other
Joe & Lisa Porter	Address 17006 Orchard Ale City/Zip	Owner	☐Mailing ☐Website ☐Newspaper ☐Friend ☐Message Board ☐ Other	ØM ØF	☐ White ☐ Latino ☐ Black ☐ American Indian/Alaskan Native ☐ Asian Pacific Islander ☐ Other
Bonni Pulte	7017 5. 163 129 54 Cily/Zip	Owner	Mailing	□ M P F	White
Please Print Paul + TURSA Pfister	Address 17213 Orchard Ave	Owner	☐Mailing ☐Website ☐Newspaper ☐Friend ☐Message Board ☐ Other	M F	
Joyce Peters	Address 16474 Pierce St City/Zip	Chiner	☐Mailing ☐Website ☐Message Board ☐ Other	□ M SA F	White
Please Print Keri Luckritz	Address 16912 M Circle City/Zip	Owner	Mailing Website  Newspaper Friend  Message Board Other	□ M ▼ F	White
Val & Karen Collins	4963 S DY Ave	Owner	☐ ☐ ☐ ☐ ☐ ☐ ☐ ☐ ☐ ☐ ☐ ☐ ☐ ☐ ☐ ☐ ☐ ☐ ☐		Myhite



### Public Hearing - May 11, 2017

Name		Interest (Property Owner,	Please Check Appropriate Boxes		
		Government Official, or Interested Citizen)	Notification	Sex	Ethnicity
Please Print UW-5 White	City/Zip Williamy NE 10P13U	Property Owner	Mailing   Website   Newspaper   Friend   Message Board   Other	Ď,M ⊖ F	White
Please Print Mart Contally	City/Zip ormand ME 68135	owner		<b>Б</b> М □ F	White Latino Black American Indian/Alaskan Native Asian Pacific Islander Other
Please Print Don Harper	16606 Dalk Street  City/Zip Ornaha NE 68130	Owner	☑Mailing ☐Website ☐Newspaper ☐Friend ☑Message Board ☐ Other	⊠M □ F	White
Alicia Harper	Address 16606 Oak Street  City/Zip Omaha NE 68130  Address	Owner		□ м 125 <f< td=""><td>White</td></f<>	White
Please Print  DON VACEK	Address 16724 SPANG CIR City/Zip 68130	ONNE	Mailing   Website   Newspaper   Friend   Message Board   Other	<b>⊠</b> €M □ F	☐ White ☐ Latino ☐ Black ☐ American Indian/Alaskan Native ☐ Asian Pacific Islander ☐ Other
Patti Hovdenes	Address 11031 L Street Omaha NE 108135	owner		□ M Ø F	White
Gary Hutter	Address 17128 L Street CMAHA, NE 68135 Cily/Zip	Ouner	Mailing Mebsite  Newspaper ☐ Friend  Message Board ☐ Other	<b>138</b> M □ F	White ☐ Latino ☐ Black ☐ American Indian/Alaskan Native ☐ Asian Pacific Islander ☐ Other
Cathy & Don Miller	Address 5051 S. 172 St City/Zip Omaha 68135	Owners		□ M ☑ F	



# Public Hearing - May 11, 2017

Name	Contact Information	Interest (Property Owner,	Please (	propriate Boxes	
		Government Official, or Interested Citizen)	Notification	Sex	Ethnicity
Dim Lohnan	Address 16761 PiNEST			M	₩ White
CLENDA BRADSALW	Address 16961 PINEST Onoha, NE City/Zip			□ M 121 F	White
Rodhey Bradshaw	Address 16461 PINE ST	yes	₩Mailing	A 21 C C 22	White  Latino  Black  American Indian/Alaskan Native  Asian Pacific Islander  Other
CARO & JOD CANChiem	Address 1650 5 FRederick CII City/Zip 68130	J	Mailing	M	
Crach jen Please Print Row Mortenses	Address 4 5 5 2 174 City/Zip 68/37			1 12	White ☐ Latino ☐ Black ☐ American Indian/Alaskan Native ☐ Asian Pacific Islander ☐ Other
deff Giadinto	Address 4242 5/67 Auc Cily/Zip 68/35		Mailing	⊠M □F	☐ White ☐ Latino ☐ Black ☐ American Indian/Alaskan Native ☐ Asian Pacific Islander ☐ Other
Please Print Kip Gardman	Address 1475 JCv21 68135	L		□ M □ F	☐ White ☐ Latino ☐ Black ☐ American Indian/Alaskan Native ☐ Asian Pacific Islander ☐ Other
Flease Print  Jom Ohig Sally "	4979 S. @156 Avz Cire	P.O.	Mailing Website Newspaper Friend Message Board Other	M D F	☐ White ☐ Latino ☐ Black ☐ American Indian/Alaskan Native ☐ Asian Pacific Islander ☐ Other



### Public Hearing - May 11, 2017

Name	Contact Information	Interest (Property Owner, Government Official.	Please 0	Check App	propriate Boxes
	The state of the s	or Interested Citizen)	Notification   Sex   Ethnicity	Ethnicity	
HAROLD T.Stsort	Address 1605 Sc 171 C+nck  City/Zip Omobe 68130  Address	400	□Newspaper □Friend		☐ American Indian/Alaskan Native ☐ Asian Pacific Islander
Martie Wagner	Address 16922 L CIR City/Zip 68135	prop.	□Newspaper □Friend		☐ American Indian/Alaskan Native ☐ Asian Pacific Islander
Please Print Stave   Bari mc Cormick	Address 3305 S NAPZ City/Zip	Se Grab	□Newspaper □Friend	□м	☐ American Indian/Alaskan Native ☐ Asian Pacific Islander
Leist	Address 438 Sc. 174 4	0	□Newspaper □Friend		☐ American Indian/Alaskan Native ☐ Asian Pacific Islander
Please Print DAVE/LAURA HAS/ANGER	Address 231> S. 166 S.	The Funer		□ м □ F	☐ White ☐ Latino ☐ Black ☐ American Indian/Alaskan Native ☐ Asian Pacific Islander ☐ Other
Please Print Tour Lesfre	Address +8:1 S 168th St	living Hopse		M □ F	White Latino Black American Indian/Alaskan Native Asian Pacific Islander Other
Please Print Pat MuEllER	Address 3112 5 1674 City/Zip	Property	☐Mailing ☐Website ☐Newspaper ☐Friend ☐Message Board ☐ Other		White Latino Black American Indian/Alaskan Native Asian Pacific Islander Other
Please Print Tim Nowell	Address 5017 S.1715- Ave Omcho, NE City/Zip	property		ØM □ F	☑ White ☐ Latino ☐ Black ☐ American Indian/Alaskan Native ☐ Asian Pacific Islander ☐ Other



# Public Hearing - May 11, 2017

Name	Contact Information	Interest (Property Owner,	Please (	Check Ap	American Indian/Alaskan Native Asian Pacific Islander Other  White    Latino    Black American Indian/Alaskan Native Asian Pacific Islander Other  White    Latino    Black American Indian/Alaskan Native Asian Pacific Islander Other  White    Latino    Black American Indian/Alaskan Native Asian Pacific Islander Other  White    Latino    Black American Indian/Alaskan Native Asian Pacific Islander Other  White    Latino    Black American Indian/Alaskan Native Asian Pacific Islander Other  White    Latino    Black American Indian/Alaskan Native Asian Pacific Islander Other  White    Latino    Black American Indian/Alaskan Native Asian Pacific Islander Other  White    Latino    Black American Indian/Alaskan Native Asian Pacific Islander Other
/		Government Official, or Interested Citizen)	Notification	Sex	Ethnicity
Sud Thomsen	Address 17228 Orchard Ave DMM-HA, Ne 68135 Cily/Zip	- Preparty Own	Mailing   Website   Newspaper   Friend   Other	Ø₩ □F	☐ White ☐ Latino ☐ Black ☐ American Indian/Alaskan Native ☐ Asian Pacific Islander ☐ Other
Please Print  David Nassi	Address 3921 Baldwin Ave Ap+96 Lincoln, NE 68504 City/Zip	Interested Citizen		M □ F	White ☐ Latino ☐ Black ☐ American Indian/Alaskan Native ☐ Asian Pacific Islander ☐ Other
Please Print Rick + Mary Erickson	Address 1711 5 170 th St City/Zip		Mailing       Website         Newspaper       Friend         Message Board       Other	□ M □ F	☐ White ☐ Latino ☐ Black ☐ American Indian/Alaskan Native ☐ Asian Pacific Islander ☐ Other
Stene Baker	Address 4505 South 168 mg,	propome	☑Mailing	□M □ F	White ☐ Latino ☐ Black ☐ American Indian/Alaskan Native ☐ Asian Pacific Islander ☐ Other
Lowell Luk	Address  U7225, /6744 5	Ham + Union	Mailing     Newspaper	M □ F	
Please Print WAYNE MOORE	Address 1405 S. 167 AVE City/Zip	HOME OWNER	Mailing       Website         Newspaper       Friend         Message Board	⊠M □ F	White Latino Black American Indian/Alaskan Native Asian Pacific Islander Other
Please Print DANA HEURICKSEN	4506 S. 174 STREET Graha 68135	Hame OWVER		<b>Æ</b> M □ F	₩hite
Pieese Print Tamara - Steve Ketcham	Address 17054 Orchard Ave city/zip Owaha 68135	Home Owner		MM	White ☐ Latino ☐ Black ☐ American Indian/Alaskan Native ☐ Asian Pacific Islander ☐ Other



### Public Hearing - May 11, 2017

Name	Contact Information	Interest (Property Owner,	Please (	Check Ap	propriate Boxes
		Government Official, or Interested Citizen)	Notification	Sex	Ethnicity
SHARON BILLS	Address 16819 PINEST  City/Zip MAHA NE 68130	OWNER	☐Mailing ☐Website  Newspaper ☐Friend ☐Message Board ☐ Other	□ M	White
Please Print Bill Shanp	Address 4310 S. 16949 CIL	Owner		ØM □ F	☐ White ☐ Latino ☐ Black ☐ American Indian/Alaskan Native ☐ Asian Pacific Islander ☐ Other
Je Lengyel	Address 13659 VSf City/Zip Orache NE 68137	Ower		⊒∕M □ F	☐ White ☐ Latino ☐ Black ☐ American Indian/Alaskan Native ☐ Asian Pacific Islander ☐ Other
Robert Beckerbaner	Address SD28 So. 163 Ave Omeha, NE 68135 City/Zip	owner		ØM □ F	White ☐ Latino ☐ Black ☐ American Indian/Alaskan Native ☐ Asian Pacific Islander ☐ Other
Please Print Mike Welna	16765 I Circle Opnoha, NE 68135	Owner	☐Mailing ☐Website ☐Newspaper ☐Friend ☐Message Board ☐ Other	Ø.M □ F	
Please Print Nicole Taylor	Address  City/Zip		☐ Mailing       ☐ Website         ☐ Newspaper       ☐ Friend         ☐ Message Board       ☐ Other	□ M <del>Q</del> F	White Latino Black American Indian/Alaskan Native Asian Pacific Islander Other
Please Print 7/M LAN CASTEX	Address 16631 WEIRST City/Zip CMAHA GG135	cure		<b>⊋</b> M □ F	White ☐ Latino ☐ Black ☐ American Indian/Alaskan Native ☐ Asian Pacific Islander ☐ Other
Annette Aughe	Address 1440 SILETHAUR CILYIZID Omaha, MELS 130	owner	☐Mailing ☐Website ☐Newspaper ☐Friend ☐Message Board ☐ Other	□ M DF	White



## Public Hearing - May 11, 2017

Name	Contact Information	Interest (Property Owner, Government Official,		Please C	heck Ap	propriate Boxes
0.000,000000000000000000000000000000000	The sea make the grant of the arthur sea at the sea at the sea	or Interested Citizen)	Notificati	ion	Sex	Ethnicity
Please Print Brian Carlson	Address 1287 Peterson Dr Omaha NE 68130 City/Zip	Neighborhood Associations Bike Commander		☐Website ☐Friend ☐ Other	⊠M □F	White
Brian Moody	City/Zip omana 68135	•	1/3010/21 10 10 10 10 10 10 10 10 10 10 10 10 10	☐Website ☐Friend ☐ Other	M □ F	White ☐ Latino ☐ Black ☐ American Indian/Alaskan Native ☐ Asian Pacific Islander ☐ Other
Daviel + Raguel Rivera	16614 CAStelate St. City/Zip Smaln, NE 68130			☐Website ☐Friend ☐ Other	□ M □ F	☐ White ☐ Latino ☐ Black ☐ American Indian/Alaskan Native ☐ Asian Pacific Islander ☐ Other
Scott Hunt	15611 Rolling Eidge Rd City/Zip Omaha, NE 68135	Neighborhand Assoc.	□Newspaper	☐Website ☐Friend ☐ Other	M □ F	☐ White ☐ Catino ☐ Black ☐ American Indian/Alaskan Native ☐ Asian Pacific Islander ☐ Other
Rontiem Buras	Address H304 S. 169Th CLRUK City/Zip	NEIGHBURHOUS NESO( THE POINTE	□Newspaper	☐Website ☐Friend ☐ Other	□ M □ F	White ☐ Latino ☐ Black ☐ American Indian/Alaskan Native ☐ Asian Pacific Islander ☐ Other
Joan Drew	Address 16918 H. Cur City/Zip	Y	□Newspaper	☐Website ☐Friend ☐ Other	□ M □ F	☐ White ☐ Latino ☐ Black ☐ American Indian/Alaskan Native ☐ Asian Pacific Islander ☐ Other
Please Print AWTHONY MAZSHALL	Address 1500 HWY 2 NDOR City/Zip LINCOLN	NDOR	□Newspaper	☐Website ☐Friend ☐ Other	□ M □ F	☐ White ☐ Latino ☐ Black ☐ American Indian/Alaskan Native ☐ Asian Pacific Islander ☐ Other
Please Print Phonda Blue	H241 5.167th Ave City/Zip		Newspaper	☐Website ☐Friend ☐ Other	□ M ØF	



### Public Hearing - May 11, 2017

Name	Contact Information	(Property Owner,	Please Check Appropriate Boxes			
		Government Official, or Interested Citizen)	Notification	Sex	Ethnicity	
Picase Print Sc.ff McClenathan	Address 17036 Kaven St  City/Zip & maha 68135	Interested Citizen		<b>⊠</b> ′M □ F	White	
Please Print JEP + Kim REGUER	Address 17010 Cede-Ple ApriloF City/Zip Omeha 68/30	inferented at item	☐Mailing ☐Website ☐Newspaper ☐Friend ☐Message Board ☐ Other	ÆM ÆF	Multiple Latino Black American Indian/Alaskan Native Asian Pacific Islander Other	
ROGER & DIANE RHOADS	1441 50 167 Ave CILVIZIO OMAHA, WB 68130	11		M OF	White	
Dannis E Byen	Address Canalya Rados & Rec. 1819 Famoun St. Sur 201 City/Zip Omaha NE 6811 G Address	Comoha Resto	☐ Mailing ☐ Website ☐ Newspaper ☐ Friend ☐ Message Board ☐ Other	XM □F		
Please Print LAPRY LEGG	ADOR Cily/Zip		□Mailing       □Website         □Newspaper       □Friend         □Message Board       □ Other	□ M □ F	☐ White ☐ Latino ☐ Black ☐ American Indian/Alaskan Native ☐ Asian Pacific Islander ☐ Other	
Please Print Thomas P Cullina	Address 16824 H CIRCLE  Se 68135	THE POINTE	Mailing   Website   Newspaper   Friend   Other	M □ F	<ul><li>☑ White ☐ Latino ☐ Black</li><li>☐ American Indian/Alaskan Native</li><li>☐ Asian Pacific Islander</li><li>☐ Other</li></ul>	
Please Print  MONTE MEADOWS	Address 17149 J ST City/Zip OnaHA, NE 68135 Address	LAKESHOLE Homeowar		<b>1</b> 26€M □ F	™ Latino ☐ Black☐ American Indian/Alaskan Native☐ Asian Pacific Islander☐ Other☐	
Pigase Print Row & Linda Tracy	Address 3 S. 169+15+. City/Zip	Rose Garden		M F	White ☐ Latino ☐ Black ☐ American Indian/Alaskan Native ☐ Asian Pacific Islander ☐ Other	



### Public Hearing - May 11, 2017

Name	Contact Information	Interest (Property Owner, Government Official,	Please C	propriate Boxes	
		or Interested Citizen)	Notification	Sex	Ethnicity
Please Print & Davis	Address 16561 PINE ST  City/Zip 68130  Address	Dr Owni	Mailing       Website         Newspaper       Friend         Message Board       Other	□ M □ F	☐ White ☐ Latino ☐ Black ☐ American Indian/Alaskan Native ☐ Asian Pacific Islander ☐ Other
Please Print	1207 5 1964657 City/Zip 68130	IS	□ Mailing       □ Website         □ Newspaper       □ Friend         □ Message Board       □ Other	□ M □ F	☐ White ☐ Latino ☐ Black ☐ American Indian/Alaskan Native ☐ Asian Pacific Islander ☐ Other
Please Print  MAUREEN FREEMAN	Address 12235.168th are City/Zip Omoho 68130	PRO Oursen	Mailing       □Website         □Newspaper       □Friend         □Message Board       □ Other	□ M □ F	☐ White ☐ Latino ☐ Black ☐ American Indian/Alaskan Native ☐ Asian Pacific Islander ☐ Other
Please Print  Rick + Cathy Dost	16823 Orchard Ave	Prop. Owner		ØM Øf	
Mardal Zimmerman Respect Aspyatynsky	Address	prop.	Mailing   Website   Newspaper   Friend   Other	⊠(M ⊠F	Mhite ☐ Latino ☐ Black☐ American Indian/Alaskan Native☐ Asian Pacific Islander☐ Other☐
Please Print Mike Surela Schneide	1422 So 167 av	Projourier	Mailing   Website   Newspaper   Friend   Other	Д м БЭ <sup>2</sup> F	☐ White ☐ Latino ☐ Black ☐ American Indian/Alaskan Native ☐ Asian Pacific Islander ☐ Other
Pleaso Print Michaup ANd	Address 4865 S. 167 AVECIR	Prop Owner	Mailing	<b>∑</b> M □ F	M White ☐ Latino ☐ Black☐ American Indian/Alaskan Native☐ Asian Pacific Islander☐ Other☐
Everette & Jan Graham	1919 S. 17574 AVE City/Zip 68130	Prop Owner	Mailing	M M F	□ Latino    □ Black     □ American Indian/Alaskan Native     □ Asian Pacific Islander     □ Other



## Public Hearing - May 11, 2017

Name	Contact Information	Interest (Property Owner, Government Official,	Please (	propriate Boxes	
Principal Conference		or Interested Citizen)	Notification	Sex	Ethnicity
Carrie Wencel	Address  N/A  City/Zip  do:	,	Mailing       □Website         □Newspaper       □Friend         □Message Board       □ Other	□м	₩hite
Fred & Suzanne Sagedal	Address 50,0 So. 173 Circle OMANA, NE 68135	2 Property OWNER	Mailing       Website         Newspaper       Friend         Message Board       Other	□м	☐ White ☐ Latino ☐ Black ☐ American Indian/Alaskan Native ☐ Asian Pacific Islander ☐ Other
RICK & Batty Marasco	Address 16725 Pagadent Plz City/Zip		Mailing       Website         Newspaper       Friend         Message Board       Other	□ M □ F	☐ White ☐ Latino ☐ Black ☐ American Indian/Alaskan Native ☐ Asian Pacific Islander ☐ Other
Please Print Ralph ETEresa Woodard	Address 16904 'O' Circle City/Zip	Homeowner	□ Mailing           □ Website             □ Newspaper           □ Friend             □ Message Board           □ Other	□ M □ F	☐ White ☐ Latino ☐ Black ☐ American Indian/Alaskan Native ☐ Asian Pacific Islander ☐ Other
Pigase Print Rhoads Jane Rhoads 1441 S.16744 Ave Omend Ne	Address 1441 5. 167th flore City/Zip Omorly 68130	Homeowner		□ M ⊠.F	☐ White    ☐ Latino    ☐ Black     ☐ American Indian/Alaskan Native     ☐ Asian Pacific Islander     ☐ Other
Joe & Connie Backes	Address 16869 Patterson Dr On ale Re City/Zip 68135	Homeowner	Mailing	M □ F	White Latino Black American Indian/Alaskan Native Asian Pacific Islander Other
Please Print Kim Ciurez	Address 9211 S. 169th St City/Zip rymaha 68134	( (	Mailing   Website   Newspaper   Friend   Other	□ M □ F	☐ White ☐ Latino ☐ Black ☐ American Indian/Alaskan Native ☐ Asian Pacific Islander ☐ Other
Please Print Dan Ciurey	Address ( )	11	☑Mailing ☐Website ☐Newspaper ☐Friend ☐Message Board ☐ Other	□ M □ F	☐ White ☐ Latino ☐ Black ☐ American Indian/Alaskan Native ☐ Asian Pacific Islander ☐ Other



Public Hearing - May 11, 2017

Name	Contact Information	Interest (Property Owner,	Please Check Appropriate Boxes		propriate Boxes
		Government Official, or Interested Citizen)	Notification   Sex   Ethnicity	Ethnicity	
Please Print Markt Luann Wells	Address 16705 Elm Circle Omaha City/Zip 68130	Property	□ Newspaper □ Friend	Ø¥ Ø¥F	☐ American Indian/Alaskan Native ☐ Asian Pacific Islander
Please Print  Mike adathy  Mainelli  Please Print	1617 So. 170 th St. 68130	U	□Newspaper □Friend		☐ American Indian/Alaskan Native ☐ Asian Pacific Islander
Don +Shirky Unrau	Address 16562 Oak St Omaha (68130) Cily/Zip	V.	□Newspaper □Friend		☐ American Indian/Alaskan Native ☐ Asian Pacific Islander
ROB PINTENLER	Address 4717 S. 167 AVE OMMHA, NE 68145 Cily/Zip	İt	□Newspaper □Friend	ÌŽ÷M □ F	American Indian/Alaskan Native Asian Pacific Islander
Please Print ARON KELCE	Address 17456 CST. OMASHA, NE 68135 City/Zip	RESIDENT	Newspaper ☐Friend		☐ American Indian/Alaskan Native ☐ Asian Pacific Islander
Please Print Gary Peller	Address 16915 HCV City/Zip	Hone	Newspaper		☐ American Indian/Alaskan Native ☐ Asian Pacific Islander
Please Print	Address City/Zip		□ Mailing       □ Website         □ Newspaper       □ Friend         □ Message Board       □ Other	□ M □ F	☐ White ☐ Latino ☐ Black ☐ American Indian/Alaskan Native ☐ Asian Pacific Islander ☐ Other
Please Print	Address City/Zip			□ M □ F	☐ White ☐ Latino ☐ Black ☐ American Indian/Alaskan Native ☐ Asian Pacific Islander ☐ Other





